

PDHonline Course C634 (8 PDH)

#### **Grand Central: Grand by Design**

Instructor: Jeffrey Syken

2020

#### **PDH Online | PDH Center**

5272 Meadow Estates Drive Fairfax, VA 22030-6658 Phone: 703-988-0088 www.PDHonline.com

An Approved Continuing Education Provider



**Grand Central** 


#### **Table of Contents**

<u>Slide/s</u>	Part Part	<b>Description</b>
Part I		
1	N/A	Title
2	N/A	Table of Contents
3~53	1	From Little Acorns
54~155	2	Neither Central or Grand
156~193	3	Lebensraum
194~250	4	Catalyst for Change
251~410	5	Taking Wealth from the Air
411~477	6	The Great Terminus
Part II		
1~63	7	79 Acres
64~189	8	Temple of Transportation
190~388	9	Inner Beauty
389~446	10	Comings & Goings
447~508	11	Time to Take a Stand
509~528	12	Revival
529~568	13	A Never Ending Story




# **From Little Acorns**

## **Surrendering the Field**




"The discussion in relation to the capacity of railways to carry freight in opposition to canals, seems long ago to have been settled, and the canal interest, with one accord, seems to have surrendered the field to the railway." American Railway Times, December 4<sup>th</sup> 1858 <u>Above</u>: Erie Canal freight barge used for recreational purposes by passengers arriving by train




"...Perhaps nothing gives so clear a bird's-eye view of the tremendous growth of the city as does a glance backward over the eighty-one years that cover the history of the New York Central on Manhattan Island...when the tide of population and traffic moved uptown, a new station was built on Twenty-sixth Street, on the present site of the Madison Square Garden. It was erected by the New York & Harlem Railroad, now a leased line of the New York Central, and shared by the New Haven Road as a tenant. This structure was one of the sites of old New York; the city was justly proud of its new terminal..."

*The New York Times*, February 2<sup>nd</sup> 1913

<u>Above</u>: illustration of the new terminal (1837) at Fourth Avenue and 26<sup>th</sup> Street



<u>Above</u>: the first *Madison Square Garden* (opened in 1879). It occupied the NY&HRR depot at *Madison Avenue* and *26th Street* (built in 1837). It became a successful 14K-seat venue that featured boxing, bike racing, circuses and ice hockey. The old station had been sold to *P.T. Barnum* (in 1871) who converted it into the *Hippodrome*. In 1879, it was renamed "Madison Square Garden."



"...The New York & Harlem Railroad was the earliest on Manhattan Island. It was built in 1832 and its terminal was on Centre Street, just back of the City Hall. At that time, however, the terminal was no more than the mere ending of the tracks, just as certain of the surface cars end their run there today...It was soon decided that a station was a proper part of a terminal's equipment, and so a little later we find the New York and Harlem Railroad building a station at White and Centre Streets, the present site of the Criminal Court Building..."

The New York Times, February 2<sup>nd</sup> 1913

<u>Above</u>: illustration caption: *"Pulling Cars from Twenty-sixth Street and Madison Avenue to Terminal near City Hall"*<sup>8</sup>



One of the NY&HRR's earliest stations in *Manhattan* was at *Tryon Row* (left). At the time, trains of two types were being pulled (a.k.a. "drawn") by horses;

- Short Cars pulled by two horses (right);
- Long Cars pulled by four or more horses

Downtown service used the shorter cars, and Tryon Row served as a switching point for people heading north (in the longer cars).






The NY&HRR was granted a charter authorizing a route from *Fourth Avenue* and the *Bowery* north to the *Harlem River*. It was incorporated on April 25<sup>th</sup> 1831 as the *New York and Harlem Railroad*, to link *New York City* with "suburban" *Harlem*. The first stretch was opened from *Prince* to 14th Street/s on November 26<sup>th</sup> 1832.

"...The city north of the new station soon began to solidify, the streets became filled with traffic, and the increasing number of passengers necessitated longer trains. When the trains grew to the unprecedented length of five cars, only the first three cars rounded the sharp curve at Broome Street and continued on to White Street. The other two were cut off where the rails left the Bowery. This expedient met conditions for a very short time. The city continued to grow, the Bowery began to be a real city street, and the people objected to locomotives running on it. To meet this difficulty the management planned New York's first 'uptown' railroad terminal. In 1837 the New York and Harlem Railroad station was completed at Fourth Avenue and Twenty-sixth Street, where the Madison Square Garden now stands, then the 'outskirts' of the Nation's metropolis..."

*The New York Times*, February 2<sup>nd</sup> 1913




In 1889, the original NY&HRR depot (serving as the first MSG) was torn down. Architect Stanford White designed the second MSG in 1890, This beautiful, 8K-seat Moorish inspired structure (left) featured cupolas, arches and a 32-story tower that made it the second tallest building in the city. In 1925, it too met the fate of its predecessor and the third MSG was completed at 50<sup>th</sup> Street and Eighth Avenue. This arena was home to the Rangers, Knicks and famous boxing matches. By the late sixties, it was outdated and replaced (in **1968)** by the fourth and current MSG, built on the site of the original *Penn Station*. 12





<u>Above</u>: present-day *Madison Square Garden* at 33rd Street between Seventh and Eighth Avenue/s (above Penn Station)

Left: the third Madison Square Garden at 825 Eighth Avenue - on the west side of Eighth Avenue between 49th and 50th Street/s. It stood from 1925 through 1967.



By 1837, the *New York and Harlem Railroad Depot* took root. It would eventually occupy the entire block bounded by *Fourth Avenue* and *Madison Avenue* (east-west) and *26th* and *27th Street/s* (north-south). In the latter part of the 1830s, the *New York and New Haven Railroad* and the *Hudson River Railroad/s* were built.

SCAW FILLES STREET CLI DOLIANS RES 1 and 1 The NewYork and Harlem Rail Road Company This Certifies that 2. -Tilly dellars each in Kand Harlem Real Hourd Company hansferallo only on the 12 by the said Mockholder a bus legal representative ensurrend rempany The New York & Harlom Ra. In testimona phone is no he haranged this entitience to be signed by its President and Secretary this ahara Ast Sandang Ver President\_





<u>Above</u>: track map for the New York & Harlem Railroad

<u>Left</u>: in 1837, the NY&HRR was constructed along *Fourth Avenue*. Built between 1878 and 1881, the viaduct reached into *Harlem* 

## The Future Growth of the City



94 NEW YORK AND HARLEM RAILWAY. C. VANDERBILT, President. WM. H. VANDERBILT, Vice-President. I. C. BUCKMOUT, Chief Eng. and Gen. Supt. O. PINCKN EV, General Freight Agent, W. J. Van Aksonar, General Ticket Agent R. C. Moose, Furzbasing Agent, General Offices-New York City. W. M. STRONG, Master Mechanic, N. Y. City, I., GAREV, Master Car Builder, Central Mur-Pas Pas Pas Exs. Mail Mis STATIONS. Mis Pas Exs. Mail Exs. SCHEDULE OF EXTRA LOCAL TRAINS. P. M. F. M. P. M. A. M. A. M. New York A. M. A. M. A. M. P. M. P. M. Lenve New York, (*Twenty-Statk Street.*) for Hataon, 7 13, 0 30 and 11 30 a.m., 3 30, 4 05, 4 50, 5 45. 6 44, 14 28 od. 71 30 p.m. Moti Haven, 7 13, 0 30 and 11 30 a.m., 3 30, 4 05, 4 50, 5 45. 6 40, 15 9 and 5 ra 30 p.m. Meirose, 7 13, 0 30 and 11 30 a.m., 3 30, 4 05, 4 50, 5 45. 6 40, 15 9 and 5 10 p.m. Morrisania, 7 13, 0 30 and 11 30 a.m., 2 30, 4 05, 4 50, 5 45. 6 40, 15 9 and 5 11 30 p.m. Morrisania, 7 13, 0 30 and 11 30 a.m., 2 30, 4 05, 4 50, 5 45. 6 40, 15 9 and 5 11 30 p.m. Morrisania, 7 13, 0 30 and 11 30 a.m., 2 30, 4 05, 4 50, 5 45. 6 40, 15 9 and 5 11 30 p.m. Fremont, 7 15, 0 30 and 11 30 a.m., 2 30, 4 05, 4 50, 5 45. 6 40, 15 9 and 5 11 30 a.m. 3 10, 4 05, 4 50, 5 45. 6 40, 15 9 and 5 11 30 a.m. 3 10, 4 05, 4 50, 5 45. 6 40, 15 9 and 5 11 30 a.m. 3 10, 16 40 and 5 11 30 p.m. William's Bridge, 7 15, 9 0 and 11 30 p.m. Woollawn, 7 15, 0 30, a.m., 3 10, 15 40 and 5 11 30 p.m. Horonxville, 7 15, 9 10 a.m., 3 10, 15 40 and 5 11 30 p.m. Hernoxville, 7 15, 9 10 a.m., 3 10, 15 40 and 5 11 30 p.m. Hards Corrier, 7 15, 0 10 a.m., 3 10, 15 40 and 5 11 30 p.m. Hards Corrier, 7 15, 0 10 a.m., 3 10, 15 40 and 5 11 30 p.m. Hards Corrier, 7 15, 0 10 a.m., 3 10, 15 40 and 5 11 30 p.m. Hards Corrier, 7 15, 0 10 a.m., 3 10, 15 40 and 5 11 30 p.m. Hards Corrier, 7 15, 0 10 a.m., 3 10, 15 40 and 5 11 30 p.m. Hards Corrier, 7 15, 0 10 a.m., 3 10, 15 40 and 5 11 30 p.m. Hards Corrier, 7 15, 0 10 a.m., 3 10, 15 40 and 5 11 30 p.m. Hards Corrier, 7 15, 0 10 a.m., 3 10, 15 40 and 5 11 30 p.m. Hards Corrier, 7 15, 0 10 a.m., 3 10, 15 40 and 5 11 30 p.m. Hards Corrier, 7 15, 0 10 a.m., 3 10, 15 40 and 5 11 30 p.m. Hards Corrier, 7 15, 0 10 a.m., 3 10, 15 40 and 5 11 30 p.m. Leave New York, (Twenty-Sixth Street.) for 6 00 5 10 4 00 10 30 8 1s 6 10 5 30 4 10 13 40 8 35 625 6 ..... 7 24 611 .... 
 7 39
 6 48
 ...
 ...
 ...
 ...
 ...
 ...
 ...
 ...
 ...
 ...
 ...
 ...
 ...
 ...
 ...
 ...
 ...
 ...
 ...
 ...
 ...
 ...
 ...
 ...
 ...
 ...
 ...
 ...
 ...
 ...
 ...
 ...
 ...
 ...
 ...
 ...
 ...
 ...
 ...
 ...
 ...
 ...
 ...
 ...
 ...
 ...
 ...
 ...
 ...
 ...
 ...
 ...
 ...
 ...
 ...
 ...
 ...
 ...
 ...
 ...
 ...
 ...
 ...
 ...
 ...
 ...
 ...
 ...
 ...
 ...
 ...
 ...
 ...
 ...
 ...
 ...
 ...
 ...
 ...
 ...
 ...
 ...
 ...
 ...
 ...
 ...
 ...
 ....
 ...
 ...
 ...
 ....
 ...
 ....
 .. Bedford ..... Katonah Golden's Bridge Purdey's Croton Falls Leave for New York from 7 19 ..... 10 37 7 20 6 cz .... 10 34 7 39 6 c8 13 36 10 41 Leave for New York from White Plains, 6 op and 9 op os.m., 13 pb and 4 is 0 p.m. Harf's Carners, 6 op and 9 ob a.m., 13 pb and 4 is 0 p.m. Scaradals, 6 13 and 9 it a.m., 13 4 and 4 as 0 p.m. Tuckahos, 6 so and 9 18 a.m., 13 48 and 4 38 p.m. Bronzville, 6 33 and 9 as a.m., 13 25 and 4 37 p.m. West Mt. Vernon, 6 ye and 9 as a.m., 13 56 and 4 37 p.m. Wedlawn, 6 34 and 9 as a.m., 15 35 and 4 37 p.m. William's Bridges, 5 30, 6 29, 8 to, 9 37 a.m., 1 07, 3 15, 4 46, 5 13 and 6 15 p.m. 22280808584488855555 6 19 13 47 10 54 11 01 Brewster's ... Dykeman's .... Towner's ..... Patterson, .... 6 13 .... 11 og 6 19 ..... 11 17 Patterion Pawling South Dover Dover Plains Wamaic Amenia Sharoo Coleman's Millerton Mt. Rigs Boston Corners. Copake Hilledale Bain's 6 55 .... 11 33 7 09 .... 12 47 7 44 1 50 12 02 7 33 .... 13 10 7 41 8 07 13 20 7 49 .... 13 37 7 49 .... 13 37 8 05 8 25 13 40 733 9 35 5 33 6 22 p.m. Tremont, 5 42, 6 51, 8 22 and 9 48 a.m., 1 637 p.m. 637 p.m. Morrisenia, 547, 636, 1 and 638 p.m. Melrose, 551, 700, 831 715 908 515 MLI 13 49 1 52 .... 649 139 449 639 138 439 6 35 p.m. Mott Haven, 5 36, 7 05, 8 Bain's Martindale.... Philmont., 6 41 p.m. Harlam, 6 01, 7 10, 8 33 and 10 06 a.m., 1 36, 2 46, 5 13, 5 45 152 \$ 25 203 ... 10 50) 4 57 6 1928 51 49 6 49 m. N. B. -A Sunday train leaves 43 Street for Pawling, and 6 600 is 30 d. intermediate stations, 9 or a.m., arriving at 43 Street 700 p.m. A. M. P. M. P. M. returns from Pawling 3 30 p.m., arriving at 43 Street 700 p.m. ....Ghent Chatham 4 Corners

"....Yes, New York was growing, and undoubtedly it would continue to grow. The new station at Twenty-sixth Street was constructed with an eve on the future growth of the city. It was used by the New York & Harlem Railroad and the newer railroad to New Haven, which used the former's tracks south of Woodlawn. Harlem trains swung out from one side of the station. New Haven trains from the other. It's capacity caused New Yorkers to swell out with a vast amount of civic pride. They told outof-town people, with much satisfaction, that 8,000 persons came in and went out by way of it every day. There were thirty trains each way a day..."

*The New York Times*, February 2<sup>nd</sup> 1913 <u>Top</u>: the NY&HRR station at *23rd Street* (ca. 1857)

Bottom: NY&HRR train schedule (ca. 1850s)


## **The Pleasant Suburban Streets**

"...After the completion of this great terminal no locomotives were sent south of Twenty-sixth Street. Horses were used to draw the cars through the pleasant suburban streets to the heart of the city. A few stops were made at the busiest cross streets, such as Twenty-third Street, Fourteenth Street, and Canal Street. Soon there was more trouble for the railroad: people began to object to the locomotives running through Fourth Avenue to Twenty-sixth street, though the tracks lay through the Fourth Avenue tunnel from Forty-first Street to Thirty-fourth Street, now used by the trolley cars. The agitation became so strong that the railroad had to buy a big open lot at Forty-second street for its engine houses and send the cars south from that point drawn by horses..." The New York Times, February 2<sup>nd</sup> 1913


#### **The Hudson River Railroad**

"....The Hudson River Railroad was an independent line at that time that clung closely to the west side of the town. When it was first put in operation...the cars were sent out from a little covered shed at the southwest corner of Chambers Street and West Broadway. Then folks began to object to locomotives going through the streets, and cars were driven by horses to the yard at Thirtieth Street, where they were made into trains and the road engine attached. This was found to be unsatisfactory. Before the close of the civil war all passenger trains were being received and sent from Thirtieth Street. It is interesting to note here that it was at this station that Abraham Lincoln was received when passing through New York on his way to Washington for the inauguration of 1861..."


The New York Times, February 2<sup>nd</sup> 1913



<u>Above</u>: a New York Central freight train on West Street (paralleling the *Hudson River*), looking north from *30th Street* (ca. 1920). The tracks were part of the *Hudson River Railroad's* right-of-way.



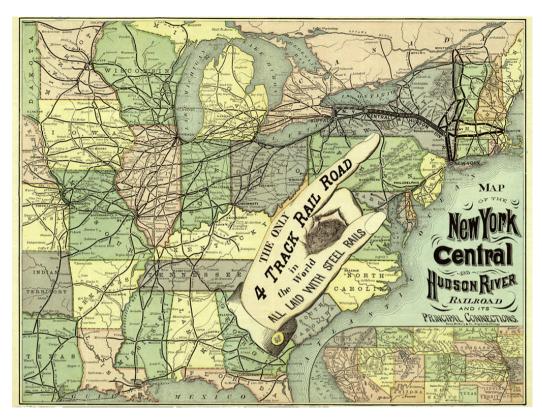
By 1841, the *Erie Railroad* connected *Lake Erie* and the *Hudson River* at *Piermont*. The railroads along the shores of the river followed. On the eastern shore, the *Hudson River Railroad* was finished in 1851, linking *New York City* and *Greenbush*, across the river from *Albany*. Once the Hudson River Railroad was built to *Garrison* (in 1848), it allowed the new prominent business class to have country estates within commuting distance of Manhattan. A *Hudson Highlands* "Millionaire's Row" evolved along the line on both the east and west side/s of the river, all the way up to *Hyde Park* where the Vanderbilt estate was located.



#### **The Commodore**

"...Commodore Vanderbilt began to play his part in the railroad affairs of the Nation...Late in the year 1862 this great railroad organizer set about buying the stock of the New York & Harlem Railroad. He is said to have bought much of it at \$9 a share. In less than a year the stock was being quoted at \$50 a share. What had caused this big jump? Rumors were in the air and in less than a twelvemonth they were justified. By 1864 Vanderbilt loomed up as the owner of a controlling amount of stock in the New York & Hudson River Railroad. With these two railroads in his control, Vanderbilt began the process of 'assimilating' a third – the New York Central. This was a union of ten little railroads, some running in the territory between Albany and Buffalo, others merely projected..."

*The New York Times*, February 2<sup>nd</sup> 1913



By the late 1850s, steam locomotives were banned below 42nd Street as part of a trend to banish them from densely populated urban areas. This lead to the need for a new terminal at or above 42nd Street. Within a short time of acquiring the *Hudson River Railroad*, "Commodore" *Cornelius Vanderbilt* added the *New York Central Railroad* to his vast holdings. He started a rail-link between *Spuyten Duyvil* and *Mott Haven* which would allow *Hudson River* trains to arrive at a common east-side terminal. Vanderbilt bought property between 42nd and 48th *Street/s* and between *Lexington* and *Madison Avenue/s* for construction of a new train depot and rail yard. It would be on this site where the first *Grand Central* would rise.

Above: New York Central & Hudson River route map (ca. 1876)

#### **Greasing the Wheels of Progress**


#### "I never lease property – always buy"

**Cornelius Vanderbilt** 

RE: his response when offered to lease the block bounded by 46<sup>th</sup>/47<sup>th</sup> Street/s and Madison/Fourth Avenue/s. The Commodore negotiated with private landlords who owned the mostly vacant land, shanties or pastures that made up the parcel of land needed for the depot and train yard. The 1850 General Railroad Law of New York State gave the Commodore an unfair advantage since this law empowered railroads to acquire property while the state courts determined its value. Vanderbilt used his own considerable financial resources to purchase the land and "grease the wheels of progress" at Tammany Hall where nothing happened if William Marcy Tweed and his "magic ring" didn't get their cut. The Commodore was well versed in the ways and means of "Boss Tweed" and the endemically corrupt New York City government of the time. A fair market value for the Fourth Avenue block bounded by 42<sup>nd</sup>/43<sup>rd</sup> Street/s was \$350K – the Commodore paid \$25K, no doubt thanks to City Hall. The new depot and train shed/yard would begin construction in 1869 and opened for business on November 1<sup>st</sup> 1871.

"....Much of New York Central's terminal land at Forty-second street was acquired more than half a century ago when real estate prices were infinitesimal compared with quotations today. The company owns 47 acres which cost it, all told, \$22,000,000, or only \$10.75 per square foot. Per acre, the cost was \$468,085. Now if New York Central were to buy this same land today, it certainly could not get it for \$22,000,000, or \$100,000,000, and the doubt is well founded that \$122,000,000 would suffice. So the statement is likely to go unchallenged that New York Central had over \$100,000,000 worth of real estate which cost it \$22,000,000 when it launched its terminalrealty enterprise..."

The Wall Street Journal, December 1912




"...Although the Central paid \$22,000,000 in all for the land, it is probably worth five times as much...It is unquestionably conservative to place the value today at \$100 per square foot. The corner of the property at Vanderbilt Avenue and Fortyeight Street, more than a block away from any part of the terminal and a much less desirable spot, a plot 27 by 100 feet was recently transferred at \$210,000 or \$77 per square foot: and another near it, 45 by 100, for \$300,000, almost \$70 per square foot..."

*The Wall Street Journal,* December 1912

Left: view looking south down Vanderbilt Avenue (from *E.* 46th Street to *E.* 42nd Street (ca. 1935) 32 "...This reclamation work by the New York Central is reclamation work in one of the costliest stretches of ground on the continent. Its end is the recovery of city blocks where the very land of every block is worth between \$2,000,000 and \$3,000,000. It is restoration of land in a part of America where, according to estimates which experts have made, the very area taken up by one of the road's Pullman cars is worth \$30,000. It means the recovery and use of a great stretch of land that would cost an almost inconceivable fortune to buy..."

The New York Times, February 2<sup>nd</sup> 1913



"...The Manhattan Hotel site at Madison Avenue and Fortysecond Street is estimated by real estate men to be worth more than \$200 per square foot. Around on the side streets leading away from the western side of the terminal, property brings at least \$50 per foot..." The Wall Street Journal, December 1912

Left: Manhattan Hotel (left), Grand Central Station (right), ca. 1910

# **The Corsair Agreement**




Left: "Commodore" Cornelius Vanderbilt. railroad baron and mastermind of the original Grand Central Depot. The Vanderbilt family motto was: Great Oaks from Little Acorns Grow, and the Commodore's heirs followed their patriarch's lead. William H. Vanderbilt inherited his father's acumen for business and began to acquire rail lines southwest of New York City, in Pennsylvania Railroad territory as far west as St. Louis. Not to be outdone, the Pennsylvania RR created a shore route paralleling the Hudson River with its terminus in Jersey City, NJ. This triggered a rivalry of monumental scale between the two great railroads. Financier J.P. Morgan recognized the threat posed to the U.S. economy by this rivalry thus he acted as intermediary between the two companies with himself emerging supreme. It came to be known as The Corsair Agreement since it was on his famous yacht *Corsair*, that the negotiations/agreement was 36 finalized.

# **The Vanderbilt Look**



<u>Above</u>: sampling of the abundant acorn/oak leaf motif at *Grand Central Terminal* (GCT). The Commodore's grandson *William K. Vanderbilt*, played a significant role in the aesthetics of GCT. With the assistance of his architect cousin *Whitney Warren* (of *Warren & Wetmore*) he pushed for "The Vanderbilt Look" which always included a celebration of the acorn (potential) and oak leaf (realization) in honor of the family motto<sup>38</sup>.



Cornelius Vanderbilt II's mansion in Newport, Rhode Island - Marble House (above), shares much of the same Vanderbilt aesthetic as GCT, including a celebration of acorns and oak leaves.

1.1.1




Vanderbilt took an interest in several railroads during the 1850s, serving on the board/s of directors of the Erie Railway, the Central Railroad of New Jersey, the Hartford and New Haven and the New York and Harlem (popularly known as "The Harlem"). In 1863, Vanderbilt took control of the NY&HRR in a famous stock-market "corner" and was elected its president. He later explained that he wanted to show that he could take this railroad, which was generally considered worthless, and make it valuable. It had a key advantage: it was the only steam railroad to enter the center of Manhattan, running down Fourth Avenue (later Park Avenue) to a station on 26th Street, where it connected with a horse-drawn streetcar line. From *Manhattan*, it ran up to Chatham Four Corners, New York, where it had a connection to the railroads running east and west.

<u>Left</u>: statue of the Commodore in front of the present-day Grand Central Terminal 40

# **The Great Operator**

"The citizens of New York will be astonished in a few days, when they have an opportunity of beholding the colossal bronze statue, with allegorical accessories, erected in honor of Commodore Vanderbilt...whether we consider him as the great operator and financier or as the steamship Commodore and railway King, or as the man who gets married after the age appointed for men to die, or as the man who is the subject of a statue which, taken all in all, is without a parallel in this or any other country, we always find him the man of boldness, originality, and the most striking popular effects." The New York Times, September 2<sup>nd</sup> 1869

# **The Virtues of Modesty**




"...But the niche remained empty. Perhaps the earlier japes had convinced Vanderbilt of the virtues of modesty...For now, he stands a hostage, in a haze of exhaust produced by the railroad's most potent enemy, the automobile..."


#### Christopher Gray, Writer

RE: a large niche was left on the third floor of the new depot for a half-ton statue of the Commodore flanked by a sailor and an Indian. Perhaps it was due to attacks by the *New York Times* directed against Vanderbilt personally (suggesting the dismembered bodies of men, women and children killed crossing the tracks (north of *Grand Central Depot*) also be included as bronze figures on the facade) that discouraged the niche from ever being used for the purpose intended.






The statue of *Commodore Cornelius Vanderbilt* by *Ernst Plassman* (left) was executed in 1869 and moved to its current location on the south facade of *Grand Central Terminal* in 1929 (above top). The eight-foot, six-inch tall, bronze statue originally stood (from 1869-1913) in a niche at the *Hudson River Railroad Freight Depot* (above bottom). 45




<u>Above</u>: period cartoon depicting *Cornelius Vanderbilt* versus *Jim Fisk* in their famous rivalry for control of the *Erie Railroad*. In 1864, the Commodore sold the last of his fleet of ships in order to concentrate on railroads. Once in charge of *The Harlem*, Vanderbilt encountered conflicts with connecting lines. In each case, the strife ended in a battle that Vanderbilt won. He bought control of the *Hudson River Railroad* in 1864, the *New York Central Railroad* in 1867, and the *Lake Shore and Michigan Southern Railway* in 1869. He later bought the *Canada Southern* as well. In 1870, he consolidated two of his key lines into the *New York Central and Hudson River Railroad*.



**NEW YORK CENTRAL SYSTEM** 

"....With these three railroads under one control all that was needed was a short line from the Harlem tracks across to Spuyten Duyvil and a bridge across the Hudson at Albany, so that folks going west would no longer have to undergo the disagreeable ferry ride there: and the great through trunk line between New York and Buffalo was established, and took the name of the absorbed upstate road – the New York Central..." The New York Times, Feb. 2<sup>nd</sup> 1913

# **The Vanderbilt Era**



NUMED STATES OF AMER



"The creation of the New York Central & Hudson River stands as a historical landmark, showing us where the era of big business – the Vanderbilt era – well and truly began"

T.J. Stiles, Author

RE: the NYC&HR Railroad capitalized at a whopping \$90 million on January 27<sup>th</sup> 1870. In April 1870, the stock paid a \$3.6 million semi-annual dividend of 4% - the largest ever paid up to that time in the *United States*.

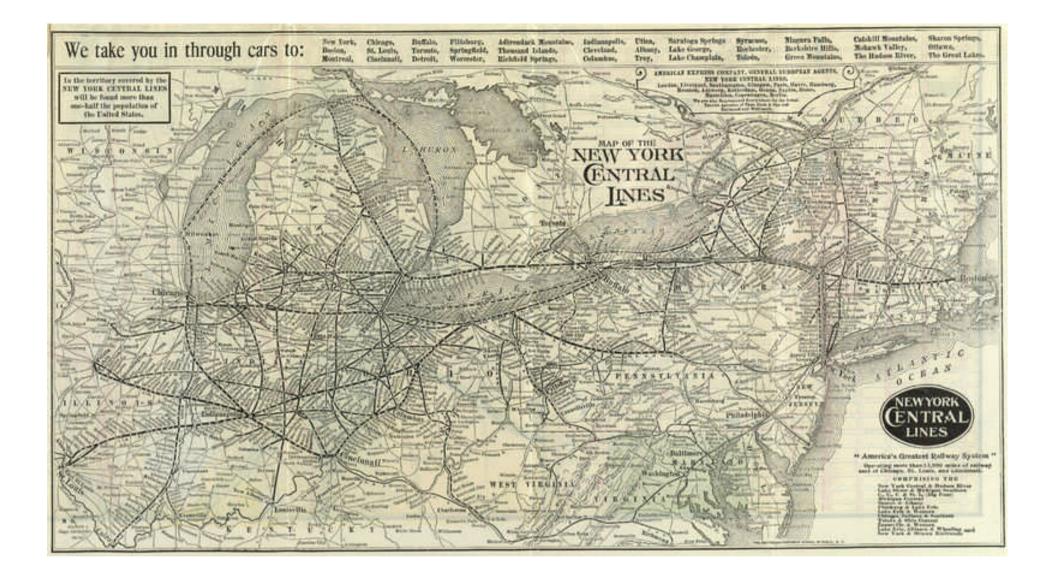


Before the Hudson Tubes, almost all railroads had their *New York* stations in *New Jersey*. The *Pennsylvania Railroad's Jersey City* terminal at *Exchange Place* was their main station for New York prior to the completion of *Pennsylvania Station* <sup>50</sup> in 1910.





In 1883, William H. Vanderbilt (satirized in a period cartoon, at left) resigned his position/s as president and chairman of the New York Central RR. but remained on the board of directors overseeing operations. Born in 1821, he died in 1885 during a heated argument over business of an aneurysm. His two sons: Cornelius Vanderbilt II and William K. Vanderbilt became NYCRR chairman and chairman of constituent lines respectively upon their father's death. By 1900, Cornelius was dead from a stroke. William renounced his executive responsibilities but remained active on the Board of Directors. The Vanderbilt family remained the major stockholder of NYCRR and its affiliated companies, but it was no longer their private domain by the beginning of the 20<sup>th</sup> Century. <sup>52</sup>




#### Above: 1918 route map of the New York Central Lines



# **Neither Central or Grand**

# **Snook's Folly**

"....Such railroading demanded a real gateway in New York. In 1860 the plans for a new station, the terminal of the newly amalgamated lines, were completed. There had been a great deal of discussion over the site. Commodore Vanderbilt settled the question by selecting a piece of ground on Fortysecond Street. He called the new station the Grand Central because of its accessibility. Its cornerstone was laid on September 13, 1869. As the station began to take shape, New York opened its eyes and gasped. Nothing like it had ever been seen. It had fifteen tracks in its train shed. Some folks said that Commodore Vanderbilt was in his dotage. Others explained the great depot by saying that the Commodore was simply building a terminal that will last for all time..." The New York Times, February 2<sup>nd</sup> 1913



"People who come to New York should enter a palace on the end of their ride, and not a shed. The stranger who visits us for business or pleasure should be impressed by the magnificence of the great city upon his very entrance within its limits. So we endorse Mr. Vanderbilt's proposed depot on 41st street. Let it be worthy of him and of the metropolis." Real Estate Record and Guide, June 5<sup>th</sup> 1869



Built at a cost of \$6.4 million and immediately obsolete at the time of its opening in 1871, Grand Central Depot was designed by John Butler Snook (at left, 1815-1901) in association with engineer Isaac C. Buckhout in the French Empire style. It would become the focal point for mid-Manhattan development serving three distinct rail lines; New York Central and Hudson River RR

• New York and Harlem RR

• New York, New Haven and Hartford RR


At the depot, each rail line maintained its own waiting room, baggage facilities and ticketing office. 58

#### The Grand Central Railroad Depot, Harlem Railroad.

Trains will commence running to and from the grand Central Depot, in Fourth Avenue, on Monday, Oct. 9; New-Haven railroad trains on the 16<sup>th</sup>, and the Central and Hudson River Railroad trains on the 23<sup>rd</sup>. It is believed that this arrangement will prevent any confusion which might be caused by having the cars of the various lines start on the same day. When trains depart from and arrive at the new depot they will not be allowed to run within a mile of each other, and their movements between the city and Spuyten Duyvil Railroad junction will be regulated by a new system of electrical signals now being arranged. Mr. Joseph H. Franklin, a popular conductor on the New-Haven Railroad for a period of twenty years, has been appointed depot-master on behalf of the New-Haven Railroad Company, and the arrival and departure of all trains of that road will be under his control.

The New York Times, October 1st 1871




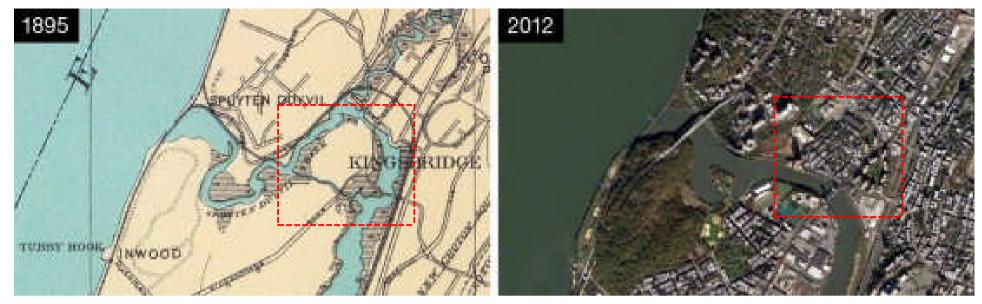


<u>Top left</u>: 1776 map showing the northern tip of *Manhattan* and *Spuyten Duyvil Creek*, which was crossed by both *Kingsbridge* and *Dyckman's Bridge.* 


<u>Top Right</u>: *New York State* survey map (ca. 1890s). The *Harlem River Ship Canal*, Spuyten Duyvil Creek and the temporary island; *Marble Hill*.

Left: NYCRR tracks and the Spuyten Duyvil Swing Bridge in open position (ca. 1964)





<u>Above</u>: map of the *Marble Hill* area (without the ship canal) from 1895 (the year the *Harlem River Ship Canal* was completed, at left) and an aerial view of the area at right (2012). Though Marble Hill is on the Bronx-side of the canal, it is still part of *New York County* (Manhattan). The NYCRR tracks skirt the north side of the canal (below) and follow the east bank of the *Harlem River* to the *Park Avenue Bridge* crossing into *Manhattan*.



# **Men Who Catch Trains**

"'I must be able to reach my place of business of an hour's time,' declared the husband. 'Of course you must.' asserted the wife, 'and we cannot afford to spend all of the difference in rent for railroad fares.'"

RE: excerpt from an 1890 essay appearing in the New York Times entitled: *Men Who Catch Trains*. In 1873, the *Westchester County* villages of *Kingsbridge, Morrisania* and *West Farms* were annexed by the *City of New York* extending the city's north-south axis by sixteen miles and nearly doubling the city's territory. The essay, encouraging settlement in these new parts of the city, pointed out how economical commuting a distance of sixteen miles could be (\$0.09/day).

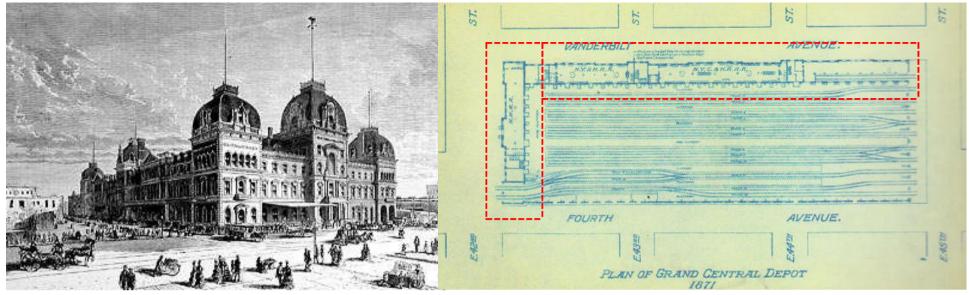
# This is the New Union Depot



"Among all our large commercial buildings, the railroad depots are those of which New Yorkers have least cause to be proud...But at last a building has been erected, where space for business, order and discipline in arrangement, ample egress, and substantial elegance of interior and exterior, are provided. This is the new Union depot...The traveling public will appreciate the convenience of the new terminus, and one of our railway presidents will have got rid of, as far as he is concerned, of a lasting reproach to New York."

Scientific American, July 15th 1871

# **Head House**



#### "One of the first American stations capable of standing comparison with the finest European train stations"

#### Carroll L.V. Meeks, Architectural Historian

RE: with its red pressed brick masonry, ornamental ironwork (painted white to simulate marble) and fenestration along classical lines, *Grand Central Depot* rivaled the facades of European train stations but lacked any rivals this side of the pond. The materials were chosen not only for their aesthetic appeal but also for their fireproof qualities. Akin to London's *Paddington Station*, the L-shaped structure surrounded the train shed. The two legs of the "L" faced south towards *42<sup>nd</sup> Street* and west towards *Vanderbilt Avenue* (the more affluent sections of the city, at the time). Referred to as the "Head House," at street level all passenger amenities including waiting rooms, ticket offices, restaurants, news stands and restrooms where to be found on the 42<sup>nd</sup> Street side (with alternate waiting rooms and baggage facilities on the Vanderbilt Avenue side).



"The Mansard Roof, which, since its introduction by Lienau and Marcotte on the house built by Madame Schiff in New York some twenty years ago, has dominated the superstructures of this whole land as completely as the Greek Temple did at one time."

RE: excerpt from a speech given at the American Institute of Architects (AIA) convention, October 1876

Left: the Grand Hotel at Broadway and 31st Street (ca.1870). Mansard roofs were an architectural fad at the time. 69



### **More Cowtown than Continental**



"Without much pretension to architectural elegance, it is commodious and well adapted to the purposes for which it was designed, and perhaps we ought not to ask much more from a railroad depot...awkwardly up-to-the minute, more cowtown than continental...End of the World Station...can only by a stretch of courtesy be called either central or grand"

RE: various critiques of the architectural style of the new Grand Central Depot 72







<u>Above</u>: *42nd Street* and *Fourth Avenue* (ca. 1893)

Left: looking east along 42nd Street (towards the Depot) from just west of Vanderbilt Avenue (ca. 1885)










The New York & New Haven RR – a tenant, was given (for unknown reasons) the premium *East 42nd Street* frontage (above) while the *New York Central and Hudson River RR* were banished to *Vanderbilt Avenue* <sup>77</sup>

## **A Singular Event**



"It was important in connection with railway trains to keep exact time...The condition of the matter was abnormal in numerous instances, there being no less than three hundred points where railroads, using different standards of time, crossed each other and exchanged traffic...On the day when the new standards took effect, the clocks of about twenty thousand railway-stations and the watches of three hundred thousand railway employees were reset. Hundreds, perhaps thousands, of city and town clocks were altered to conform...Probably no such singular incident has ever before happened, or is likely to occur again."

<u>Above</u>: clock/s on *Grand Central Depot's* towers. On November 18<sup>th</sup> 1883, standard time zones were established across the *United States* to satisfy the railroad's need to maintain consistent time schedules.

### Waiting for the Word

"Conductors, trainmen, and others are compelled to keep their watches in strict conformity with the superintendent's clock...The time is distributed over the line each week day as follows: At 10 o'clock 58 minutes and 30 seconds A.M. the word 'time' is sent by the main office to the telegraph stations between New York and Albany. The word is repeated for 28 seconds, during which time operators must see that their instruments are adjusted. At 10 o'clock and 50 minutes the seconds commence beating and continue for 50 seconds. The word 'switch' is then sent over the wire, and operators having electric clocks connect them immediately with the circuit known as No. 9 wire. Ten seconds are allowed in which to make the connection. At 11A.M., with one touch of the New York key, the hands of the different clocks are set to 11 o'clock. If they are fast or slow they change at once to the hour named."

Railway World, August 7th 1880


## In Charge of Time



"Jacob Bachtold, who is in charge of time in this vicinity for the New York Central. He superintends a thousand clocks...In regulating all clocks, Bachtold depends on a twentyyear-old Hamilton watch...He checks this every morning with a master clock in the train dispatcher's office, which is checked twice a day with the Naval Observatory in Washington...Eventually, after worrying over twelve time clocks used daily by Central employees, he gets around to the grandfather's clock in the office of Frederick E. Williamson, president of the railroad, on the thirty-second floor of the Park Avenue building....He regards clocks as personalities and can tell in advance how they'll go wrong...Clocks have been his life since, as a boy, he was apprenticed to a clockmaker in Switzerland, where he was born. He's sixty-three now, and estimates that he has walked thirty thousand miles inspecting clocks since he went to work for the Central, in 1903. He had only fifty clocks to look after then. Twenty of these are still in use."

New Yorker magazine, April 27th 1940

<u>Above</u>: "Clock Master" *Jacob* "Jake the Clock Man" *Bachtold* checks the accuracy of a clock in GCT (ca. 1950). The Clock Master was/is responsible for maintaining all the clocks throughout GCT.




"Whatever time I give them, that's the time the railroad runs on,' the 61-year-old Mr. Kugler said. 'Imagine if one day I decided to set things just a minute late...' Each Grand Central Clock has two hands and is operated by batteries that wind up a spring that in turn drives the clock mechanically...Nearly all the clocks are connected to the 'master clock' in Mr. Kugler's workshop, an instrument that keeps the rest of them in line. The master clock sends out impulses that can correct errant clocks up to two minutes each hour." The New York Times, April 25th 1980 Left: GCT Clock Master Paul Kugler, successor to Jacob Bachtold, adjusts the "Ball Clock" atop the Information **Booth (ca. 1978)** 84

### **The Great Train Shed**



"The central space, 630 feet by 200, forms a monstrous car-house, to which admission is gained by the ten iron arches at the north end of the building. The height of this immense car-shed is ninety feet. The roof is formed of glass and corrugated iron, and is supported by thirty-one semicircular trusses of iron, each measuring four feet in width by one foot in thickness. These trusses are painted in rich colors, and on the lower sections there is a good deal of gilding, while the iron sheeting extending between the arches is painted a blue tinge...At night the interior is lighted up by twelve chandeliers, each provided with one hundred lights and a large reflector..."


The Railroad Gazette, July 1871






<u>Top left & right</u>: the *Train Shed* under construction via a "traveling stage" scaffold (ca. 1869) <u>Left</u>: North Facade of the Train Shed with its ten "iron arches"

87




"The train-house portion of this great building was erected with extraordinary rapidity, by means of traveling stage, upon which the arched girder trusses were successfully built and placed in position." 88 American Architect and Building News, November 29<sup>th</sup> 1884




"....The first train left the train shed on Oct. 7, 1871. According to contemporary notices this wonderful shed covered four acres of land, had two acres of offices under its roof and required fifteen miles of steam piping to heat them. It conveniently accommodated a daily traffic of eighty-eight trains, three of them through expresses to the West. During its opening year, 4,000,000 people passed through its doors..."

*The New York Times*, February 2<sup>nd</sup> 1913





### *"The largest railway passenger caravansary in the world" New York Herald*, June 30<sup>th</sup> 1871

RE: influenced by another train station (*St. Pancras* in *London, England*), the great *Train Shed* adjoining the *Head House* rose to nearly 100-feet and spanning 200-feet were thirty-two wrought-iron trusses forming a semicircular arch extending from the Head House to the train yard for 652-feet. With the interior illuminated by gas lamps and the roof made of hundreds of panes of glass set between the trusses, the shed gave off a majestic glow and quickly became a tourist attraction, second only to the *U.S.* <sup>90</sup>





"Occupying, as it does, a site of nearly ten acres, St. Pancras is undoubtedly, if not from an architectural, at least from an engineering point of view, the finest terminus in the world. Its most interesting and peculiar features is the roof. While it has the widest span of any roof in existence, the space beneath is unbroken by ties or braces, common to all others." Scientific American, December 1869 RE: St. Pancras Station, London





<u>Above</u>: the modern-day *Barlow Train Shed* <u>Left, Above & Below</u>: *St. Pancras* (a.k.a. *Barlow*) *Train Shed*, London under construction, 1864






This unusual photograph of the interior of the old Grand Central Station, replaced in 1913 by the present Terminal, in New York City was "discovered" recently by D. Koller, Photographer, in the files of the Engineering Department. Taken in 1902 and showing the first bulletin board, left, of the 20th Century Limited, it is the only picture known to be in existence shawing the old train gates and approach to the trains at the platforms. Old memories will be awakened in many people by this photograph and some may even recall the polished cuspidor shown sitting in solitary grandeur between the gates.

"Among the many unexampled improvements in this new enterprise are the stone platforms, the steam heating arrangements, gates, and other contrivances for the convenience, safety and comfort of travelers...It will be the largest and most complete depot, in every particular, in the world."

The New York Times, December 8<sup>th</sup> 1870





"Located far up on the north wall of the depot, the view from its broad window extending over the intricate network of rails is a small cabin...On the wall hang signal indicators and bells, time tables, and a huge clock. On the table before the single occupant are a telegraph instrument, a record book, and three rows of ivory buttons, twenty in all. This is the dispatcher's office, and here, by pressing the buttons or manipulating the telegraph key, he controls the movement of every train going or coming, the buttons, through simple electric bells, governing everything near and about the depot, the key transmitting instructions to far off points."

#### Scientific American, December 25th 1875

<u>Above</u>: illustration from *Scientific American* (left) of the *Grand Central Depot* train dispatcher's office (1875). At right, the *Grand Central Depot's* yard (ca. 1891). Note the *Control Tower* (outlined) 97



Primrose & West's Big Minstrels at Grand Central Depot (ca. 1897)

# **The Flying Switch**



During the depot's first full year of operation (1872), its *Train Shed* (inclusive of twelve tracks and seven platforms) handled eighty-five trains per day. Despite its vast size and monumental design, the shed was a dirty place given the steam engines of the day spewing smoke and cinders in the enclosed space. Surfaces were blackened and difficult to keep clean.

"While wondering at the speed with which this train approaches the station, you suddenly discover that its locomotive is running alone, and at some distance ahead of its following cars, from which it seems to have broken away. From a certain point the locomotive takes a track that runs outside the station, while from the same point the train follows another line of rails, over which it rolls of its own momentum into the great building. You have witnessed the making of 'a flying switch,' and a very neat one at that." Harper's Young People, May 23<sup>rd</sup> 1893

### "Cornelius Vanderbilt and his immediate successors possessed a laudable devotion to cleanliness, which revealed itself in their aim to keep the station free of smoke"

RE: the New York Central's engineers; at the insistence of Vanderbilt himself, developed a system of minimizing the pollution generated inside the shed by the steam engines. Called "Flying In" and/or "A Flying Switch," a train approaching the depot would detach the engine (from the cars), accelerate and be directed to a side-track. The forward momentum of the train would allow the cars to "glide" into the depot's yard while the brakeman applied the brakes to bring the engineless train to a safe stop. Egress was easier since the engine was at the head of the train (near the shed's open-end) so smoke and steam exited into the atmosphere rather than the shed. Noise was also kept to a minimum with train whistles only sounded in emergency situations.



Inexplicably, the tracks of the *Train Shed* had an unusual, dysfunctional arrangement. Outbound trains left from the west side of the shed while inbound trains arrived on the east side. This defied logic since this track configuration meant that inbound/outbound trains had to cross each other's path thus creating hazardous conditions given the volume of trains and limited visibility from the belching smokestacks of the locomotives. Passengers also complained about the crowded conditions and long trek to the platforms.

### **Most Fearful Deathtrap**

"...most fearful deathtrap...in this now populous quarter, one has to but stand a few minutes in 45<sup>th</sup> Street, where the cars enter and pass out of the depot, to see the peril to which life is daily put...and to wonder that more people are not wounded or killed for their temerity in attempting a crossing...There is a continued ringing of bells and screaming of whistles that is confusing to the senses, awakened to the possibility of danger from an unknown or unseen quarter..."

The New York Times, 1871

RE: the "no man's land" that was the two block wide nexus of tracks north of *Grand Central*. Besides the smoke, sparks and cinders from the trains themselves, the closely laid surface tracks stymied cross-town traffic and the 600-foot wide train yard interfered with the city's grid plan. Of greater concern to the average *New Yorker* was the danger posed when trying to traverse the tracks (above 45<sup>th</sup> Street)

### **A Source of Great Public Danger**

"The Forty-second street depot is simply an enormous nuisance where it stands, a source of great public danger; it cuts the city into two parts, and makes traffic from east to west above Forty-second street a matter of imminent peril to life and limb. And as the Commodore has shown no disposition whatever to be shown to him when the question of public convenience impends. All good citizens, from this time forth, will insist that Commodore Vanderbilt must clear off this island."

Real Estate Record and Builders Guide, February 10<sup>th</sup> 1872

### Valley of the Shadow of Death

"Cross not Fourth Avenue at the peril of your lives,' is the dictum of the great Vanderbilt...someone living on East 46<sup>th</sup> Street near Third Avenue, and wishing to go to 46<sup>th</sup> Street and Fifth Avenue, has to go to 42<sup>nd</sup> Street or 49<sup>th</sup> Street, making a detour of a half mile because this monopoly has made it unsafe to cross at any other point...There is no single thing on New York Island so dangerous to the community and prejudicial to its interests as this Valley of the Shadow of Death, which cuts the city in two its entire length, and stretches, unpaved, ungraded, and is given over to the hundreds of locomotives that continually dash up and down, through the richest district of New York"

RE: myriad sampling of complaints and protests concerning the *Grand Central Depot's* grade-level tracks

# A Trip of Daring


"...The completion of the Grand Central depot, however, brought no rest for the railroad management. Within after a month after it was finished there was a great public clamor. Several cross streets passed over its approach yards at level; in fact, there were grade crossings all the way north in Fourth Avenue to Eighty-sixth Street. The horse cars in Fifty-ninth Street used to have constant hair breadth escapes at the Fourth Avenue crossing, and that was nothing to the crossing at Forty-fifth Street, at the mouth of the train shed. A driver who took his wagon across those fifteen busy tracks literally took his life in his hands. It was a trip of daring for foot passengers. Beyond the wooden trestle leading down to the Harlem plain there were also many grade crossings before the drawbridge at the Harlem River was reached..." The New York Times, February 2<sup>nd</sup> 1913

## Sink the Track and Arch it Over

"...The deaths at the many grade crossings were so frequent that an agitation against the road was started...Mass meetings were held over Harlem, Yorkville, and in the district between Forty-second and Sixty-third Streets, and the watchword was 'sink the track and arch it over.' Well known speakers appeared at the meetings, and the agitation grew so rapidly that the whole city was up in arms..." The New York Times, February 2<sup>nd</sup> 1913 Sink your tracks, you railroad magnate! Arch it over well and strong Do not wait the law's stern mandate And your nuisance thus prolong RE: poem protesting the NYCRR's "juggernaut" "...The railroad was finally compelled to take action, but succeeded in having the city pay one-half of the expense, at which there was little complaint, so anxious were the citizens for the improvement..."

The New York Times, February 2<sup>nd</sup> 1913

RE: the public outcry combined with the Commodore's desire for his *right-of-way* to accommodate four rather than two tracks led to a compromise solution. Starting at *45th Street*, the grade was lowered and a dozen trestle bridges (connecting the north and south-bound lanes) would span the sunken tracks until *56th Street*, where a tunnel commenced below *Park Avenue*. Between *98th* and *116th Streets*, a stone viaduct was constructed (due to swampy soil conditions). Construction began in 1872 and concluded two years later, in 1874. Though there were public protests, the *City of New York* split the cost of sinking the tracks with the NY&HRR.



NY&HRR's four-track stone viaduct over the *Harlem Flats* (ca. 1876). The trains made stops at *86<sup>th</sup>*, *110<sup>th</sup>* and *125<sup>th</sup> Street/s* along the right-of-way.

# Pity Mr. Vanderbilt

"All charitable persons pity Mr. Vanderbilt as a poor man who is compelled to spend his frugal income in lowering the railway tracks in Fourth Avenue, merely in order that the people may not get themselves run over and killed by passing trains...The City of New York was rendered liable, with wonderful legislative promptitude, for the payment of several millions of dollars to assist Commodore Vanderbilt in paying the expenses of partially restoring Fourth Avenue to the public to whom it belongs"

The New York Times, 1874

RE: fearing additional mandates for a safer *right-of-way*, in 1873 the NYC &HR Railroad proposed to further reduce congestion by tunneling through solid rock all the way up to 96<sup>th</sup> Street. Iron fences and plots of grass flanked the sunken tracks (vents allowed the train engine's smoke and heat to escape) thus justifying the renaming of *Fourth Avenue* (north of *Grand Central*) to *Park Avenue*.

## **The Underground Railway**

### THE UNDERGROUND BALLWAY, NEW TORE CITY.

NUMBER III.

(Beatinged from page \$5.1

130th atreat to 70th street, and shows the averagenest of the | the wall, which, in general, is fifteen feet above praise, 1 surface of the street upder which these tunnels pass, and the top course of this masoury is composed of stopse fourteen wentilating openings of the tunnels. Fig. 7 is a cross sectional inches thick, two foot wide, and three feet long, with pointed elevation of the same, showing the mode of construction. bells and joints.

This hos beam tunceling is only reported to where suffi- Between the two suter walls and thiriteen feet distant In our paper for November 14, page 307, we began our de eisen headway could not be obtained for the arched brick from them in the clear, are placed the two inner walts of erription of this great engineering work, giving a diagreen immels. By again referring to the profile (rage 100), it will brick, residing on a situe or gasias rubble foundation, three of New York city and the adjumnt territory, showing the to seen that it has been found eccordion to use this latter feet thick and three foot wide below railroad grade. The position of the Underground Hallway, now nearly completed kind of tunnel only where the difference of railroad and walls which rise from these foundations are built of brick through the northerly portion of the sity, 41 miles, and files avenue grades is greater than 10 fest, while the hean tan. without batter, are twenty inches thick and high enough to routs of its authorized extension down town, under Broad and is used, with a slight alteration of the stress grade, at receive the pool beams, and are tied with firs sources of way to the Battery, 44 miles. We also muve a profile of the points where this difference is as small as 11 fast, and, as a North River bine stone, five inches thick and well dressed,



Left: newspaper article (ca. 1874) concerning the "Beam-Tunnel Op-Fourth eration on Avenue" (59th to 76th Street/s shown in drawing). It was more commonly referred to a "The Underground Railway."


### Fig. 6.-THE UNDERGROUND RAILWAY. NEW YORK CITY .- BEAM TUNNEL OPENINGS ON FOURTH AVENUE 50th TO 76th STS.

selfwary, showing its grades, dopths below surface, street [consequence, more than five thousand foot, of what would [Aldag the top of each of these two inner walls run able by grades, character of the work, etc., also the contract prices otherwise have been open out, has been covered in with side, the flanges teaching, two if shaped wrought from givpaid for the work, outline of the law for construction, names beam tunnels.


of the official supervising sugments, manner of the ungineers. Like most of the other tunnels used on the work, the bolts, in the manner shown in Figure 10, 11, which illustrate the in charge, contractors, sto. We also guve a view of the first beam tonnels are divided into three separate tunnels, one method of binding together the giviers, and of fastering the bridge over the reliway, at 45th street. In our following tained within four walls, two outer and two inner, up. roof beams to the girders. These longitudinal girders are number, November 21, yage 222, we gave a cross sectional holding the root, which is compassed of wronght iron beams of the best wronght iron, weighing one hundred and investyslevation of the open cut of the vallway on Fourth avenue, with turned brick arches between them; the roof, in its turn. Eve pounds to the linear yard, and are joined tenginetizative with a view of the bridge ever the open out between 504 mattains the earth and paving of the street. The two out- in such wise that, should any perton of the brick wall supand 63d streets, with a description of this open portion of side walls are a continuation of the retaining walls of the porting them he by any actident thrown down, the longituthe line, dimensions, etc. We new come to that section of open cat, described in our last paper, and are built of gueins dinal girdners will offer a rigid support to the roof beams the railway passing entirely under the surface of the ground. rubble masoury of the same class as that used in the before and the sarth resting upon them. On top of the lengths. where the construction of what are known as the beam tan described retaining walls, seven net thick at millroad grade, dinal 10 inch globers and bound to them by half, in holts nois legins.

ders, twolve inches deep and bound together by half lath and aloping off theans with a latter, on the inside face, of passing through the flarges, as shown in Figs. 10, 11, rost the Fig. 6 is a view on Faurth avegue, looking moth, from con fach to the foot, to a thickness of three feet at top of iron beams composing the root. These are ill shaped


120



"A portion of the new Underground Railway, on Fourth avenue, has just opened for traffic, namely, from Grand Central Depot at 42nd street, northerly to 98th street, over two miles. All trains of the Harlem, Hudson River, and New Haven Companies now run underground, and their withdrawal from surface of Fourth avenue gives great satisfaction to the inhabitants residing on the line. The vibrations produced by the passage of trains is scarcely noticeable in the adjoining houses. The avenue surface above the railway tunnels is now being repaved, and will soon present a most beautiful, attractive appearance. A stranger in passing through this portion of the avenue would be surprised if told that, directly under his feet, the trains of three great railways were flying along at lightning speed.' Scientific American, June 5th 1875



Left: the sunken tracks of the "Beam-Tunnel" along *Fourth Avenue* between *49th* and *56th Streets* (ca. 1890) <u>Right</u>: central portion of the Beam-Tunnel underground railway (ca. 1909). The central tunnel had two tracks while adjacent tunnels (on each side) housed a single track. The tunnels were fully brick-enclosed from *67th* to *71st Street/s* and from *90th* to *97th Street/s*.

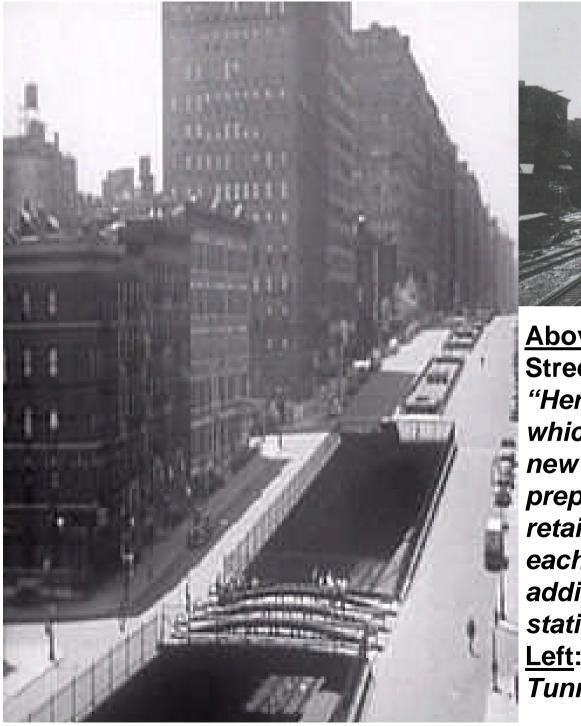




<u>Left</u>: behind *Grand Central Depot* during the blizzard of 1888. Note the bridge over the tracks (above, at 45<sup>th</sup> Street). "...seven or eight trains passed without affecting our nervous system. What happens is a short roar and rumble and a puff of white smoke. Some people might mind it very much – to me it would not be in the least disturbing, much less so than the jingle of a cable car, for instance."

Edith Wharton, Writer

RE: excerpt from a letter to a friend written in 1896 (she lived in a townhouse on *Park Avenue* at 78<sup>th</sup> Street)





<u>Above</u>: looking south from 56th Street (1905). The caption read: "Here we see seven tracks, of which three are temporary, while new tracks are being laid preparatory to electrification. A retaining wall is being built on each side of the cut to allow additional space for an enlarged station approach." <u>Left</u>: the expanded Park Avenue 126


## **Two Tunnels**



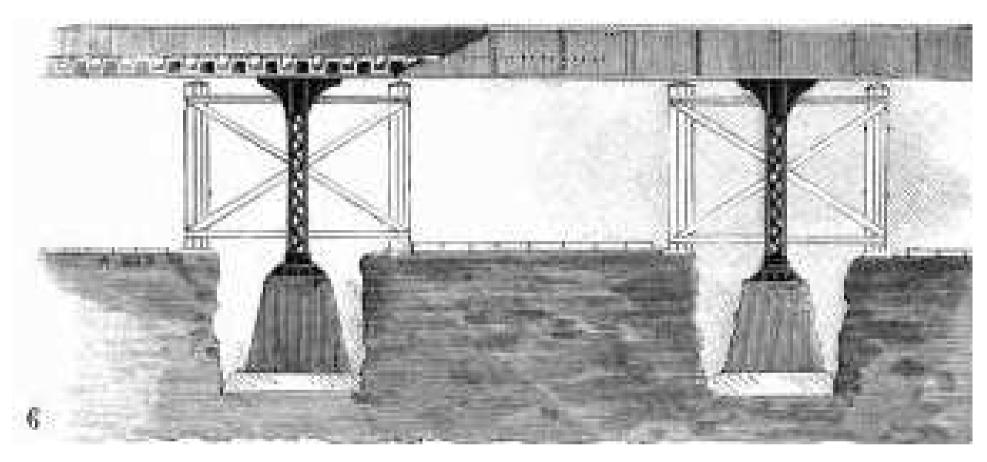
"...This railroad was partially operated through two tunnels. The first of these cut through the crest of Murray Hill from Thirty-fourth to Forty-first Street. The second was the socalled 'rock tunnel,' extending from about 86<sup>th</sup> Street to about 100<sup>th</sup> Street. From it the railroad descended over a timber trestle – about which timid folks were always nervous – to the Harlem plain..." The New York Times, February 2<sup>nd</sup> 1913

Above: NY&HRR's Harlem trestle

### **The Park Avenue Improvement**




"The Grand Central Depot, at the corner of Fourth Avenue and Forty-second Street, in this city, is the main railway terminus on Manhattan Island, it is reached by four tracks on the line of Fourth Avenue, running south from the Harlem River. The tracks start from the street level at the Grand Central Depot, the entire region about the depot being given up to the track yard, round-houses and other structures appertaining to the railroad service. A few blocks above Forty-second Street the streets crossing Fourth Avenue are provided with bridges, but for a space of several blocks Fourth Avenue cannot be crossed. At about Fortyninth Street the tracks begin to be depressed, and up to Ninety-eighth Street they run virtually in a tunnel, over two miles long. This leaves the street above unencumbered. The avenue is 140 feet wide, and through its center and above the tunnel are a series of little parks, whence the name of Park Avenue has been given to it. Trains passing through the tunnel have an unobstructed track and do not reach the ground level until they get to Ninetyeighth Street, Here the street grade falls rapidly and the car tracks are carried on an elevated viaduct of stone and earth filling. At 106th Street the work of the Park Avenue Improvement Commission begins. It consists in making connections to and in building a four-track elevated steel viaduct from 110th Street to Mott Haven, where the tracks gradually run down to the depressed road in the annexed district (the Bronx). The general aspect of the finished 130 structure is shown in Fig. 3 (above)..." Scientific American, April 28<sup>th</sup> 1894



"...The way is carried on three rows of lattice steel columns, each row supporting plate girders. The intermediate cross trussing is provided by the flooring, besides which there is a transverse lattice girder for each set of columns. This is arranged on the solid floor system, now in extensive use by the New York Central Road on its bridges. A cross section of it is shown in Fig. 6 (above). It virtually consists of a series of three-sided box girders built up of steel plates and angle irons. The plates are three-eighths inch thickness, and the depth of the vertical plates averages 18 inches with a width of 14 inches. The channels thus formed are open alternately above and below, and cover the entire area with a water-tight floor. From center to center of cross space the distance bridged by the girder floor is 28 feet, giving a total width of floor of 56 feet, a plate girder running along each side and one through the center. The girders are 7 feet 2 inches deep, and the webs are of three-eighths steel for the side and 9-16 for the center girders. From center to center of columns is 65 feet..." 131






**Figure 4** – The Harlem River (RR) Bridge


"...The street beneath the viaduct will be graded and paved, and is to be thrown open to the public, leaving the full width, 140 feet between house lines, open and unobstructed, except by the three rows of columns. The Harlem River is to be crossed on a four-track high level bridge, with a center pier drawbridge. Immediately across the river Mott Haven is entered, and here an elevated level station is to be built. The Harlem River bridge is shown in Fig. 4 (above), the Mott Haven station in Fig. 1 (above)..."

Scientific American, April 28th 1894

"...One of the purposes in carrying out the improvement is to free the street from the encumbrance presented by the stone viaduct and to do away with bridges at street crossings. This is an object of such importance as to justify the city in paying a part of the expense. The use of an elevated bridge over the Harlem River is also one of the most important features of the work. The river in question is a legal waterway open to navigation. A low drawbridge, such as in use at the present time, is not only an obstacle to vessels, but the necessity for its periodical opening has interfered with the running of the trains. The new bridge is to be so high that the majority of vessels using the Harlem River can pass under it. Thus, while it can be opened, it will be rarely that the necessity for doing so will arise. The bridge, by its high level, will at once improve the conditions of railroad and river traffic..." Scientific American, April 28th 1894




"...The system of carrying out the work without disturbance of traffic remains to be described. In Fig. 5 (left)) is given a view of the work of erection looking north from 107th Street. Here the operations include removal of the viaduct now carrying the roadbed and its replacement by the new structure. Temporary wooden trestle work is to be built on each side of the present viaduct and on this the trains are to run reaching the grade of the old road at about 115th Street. This leaves the ground clear for the demolishing of the old and erection of the new viaduct. When 115th Street is reached, where the tracks begin for part of their extent to be depressed, another system is adopted. The side columns are put in place, as shown in Figs. 6 and 7 (right T&B). But the tracks being all occupied, it is impossible to put in the center columns. Accordingly wooden trusses are to be thrown across from the lines of the side columns, and resting on the old retaining wall, and these trusses provide a center bearing for the center longitudinal girder. In this way, as also shown in Figs. 6 and 7, the full permanent flooring is sustained by side columns and temporary transverse trusses. The trains at this stage can run over the new tracks, definitely abandoning the old. This leaves the ground clear for work. The center piers will now be built, the columns will be erected on them, 134 and after the columns are in place the wooden trusses will be removed..." Scientific American, April 28th 1894




"...In Fig. 8 (above) we show the relations of the old to the new. The locomotive is on the old tracks. Along the line are seen the side columns, whose bases are on the street grade, and the side girders, marking the viaduct bed, are seen resting on the columns..."

Scientific American, April 28th 1894



"...This procedure it will be observed is adopted to keep four tracks in use. But the temporary Harlem bridge will be a twotrack structure. For a short distance below it, therefore, the four tracks are merged into two lateral ones, as shown In Fig. 2 (above). This leaves the scene unobstructed, and the viaduct can be built at this place without any special methods of construction..."


Scientific American, April 28th 1894



"...The sequence of the *improvement* provides, as said, for a four-track elevated level bridge over the Harlem River. This in itself will be an innovation, and will be the only four-track bridge of this description in the world. To enable it to be built without interruption of traffic, a temporary viaduct with a draw-opening (left) has been erected to the westward. The tracks will pass over this structure while the main bridge is being erected. The temporary draw of the hinged type, swung from horizontal to vertical position when opened, is quite peculiar, and in itself is an object of interest..."


Scientific American, April 28<sup>th</sup> 1894

THE FARM AVENUE IMPROVEMENT IN NEW YORK CITY-THE TEMPORARY DRAWBEIDGE ON THE HARLEM RIVER.




original low-level The railroad bridge across the Harlem River (looking east, towards *Mott Haven* in the *Bronx* at left, ca. 1867) was owned by the New York & Harlem Railroad and was also used by the New York & New Haven RR, which used the pair of tracks to access Manhattan. It would be dismantled and replaced by a temporary two-track drawbridge bridge while a four-track, high-level swing bridge was constructed in the 1890s. 138

## **The Mott Haven Station**



THE PARK AVENUE IMPROVEMENT IN NEW YORK CITY-MOVING THE MOTT HAVEN STATION.

"...The Mott Haven station was situated on the west of and close to the tracks used by three railroads, the New York Central, New York and New Haven and the New York and Harlem Railroads, immediately north of the bridge. Two tracks occupied the roadbed. The place was reached by a curve. Two operations were contemplated by the engineers for this place—the road is to be changed to a four-track way and the curve is to be made an easier one. It therefore became necessary to move the station fifty feet to the west to give room for the four tracks on the newly determined curve. The station is a brick building 185 feet long and averaging 35 feet in depth. The tower, which is seen in the cuts rising to one side of the center of the front, is 19 feet square and 80 feet high. The weight of the tower alone is estimated at 500 tons, the rest of the building weighing 1,200 tons. Messrs. B. C. Miller & Son, of Brooklyn, N. Y., the firm that moved the Brighton Beach Hotel in 1888, were in charge of the moving, which was recently executed with great success. The problem was a very difficult one, as the least inequality in support or in moving strain would have cracked the brickwork..." 140



"...The building was first placed upon Georgia pine blocking, generally of 14 x 14 inches cross section, the distribution of the underpinning and ways being shown in the cuts. The weight to be moved was so great and the building so liable to damage that the ordinary system of blocks and falls and windlasses was discarded in favor of jack screws. Fourteen jack screws, each of <sup>3</sup>/<sub>4</sub> inch pitch, 3<sup>1</sup>/<sub>2</sub> inches diameter and 12 inches long, were distributed along the front of the building. Each screw had as abutment for its outer end or head heavy timbers secured to the ground ways by chains. The other or threaded end of the screw entered a hollow beam, such as used by builders, and the end of this beam bore against the transverse sliding ways..."

"....Soap was first applied to the ways by rubbing on the exposed surfaces, while between sliding and ground ways, where one crossed the other, thin slices of soap were introduced. The surfaces were then further lubricated with tallow, and all was ready for the start. The screws were turned until all felt the strain. There were four screws along the tower point. These were gradually turned until the tower moved a perceptible amount - perhaps a sixteenth of an inch. Then the whole series of fourteen screws were turned in unison by stroke of bell. At each stroke one-quarter of a turn was given to each, and the screws being of <sup>3</sup>/<sub>4</sub> inch pitch, this advanced the building three-sixteenths inch for each bell stroke. As the screws had a working length of 12 inches, some fifty readjustments were required for the distance. A week of work was required. Two men were assigned for each tower screw, which had to give an average thrust of 15 tons each, and one man worked each of the other ten screws, and one foreman directed the turning. Thus nineteen men only were directly concerned in the moving. Even the brick entrance porch was moved with the rest, although it had originally been decided to tear it down and rebuild it. The main body of the building varied from 29 to 50 feet deep. Taking this feature and the porch into consideration, it will be seen how very irregular the structure was in plan; yet, after the transfer, hardly a perceptible crack could be found in brickwork or interior finish." Scientific American, May 12<sup>th</sup> 1894



The 97<sup>th</sup> Street tunnel portal, looking south - present-day (left). Between 97<sup>th</sup> and 99<sup>th</sup> Street/s, the tunnel emerges onto the Harlem viaduct (right) to the Park Avenue Lift Bridge which carries four tracks across the Harlem River into the Bronx and points north of New York City.





By 1888 (with all the tracks below grade) the right-of-way extended to the *Park Avenue/NY&HRR Bridge* over the *Harlem River* (1890s high-level swing bridge at left, present-day lift bridge above) FORD & CO., Proprietors. **Dew York CITY.** HOTELS may change greatly in one year's time; in two years they are often completely transformed. Every traveler recognizes this fact. The

CRAND CENTRAL DEPOT.



(4th Ave., 41st and 42d Streets, opposite Grand Central Depot)

has been steadily improved during the last decade, until it stands to-day as the leading family and tourist hotel of moderate cost in the city of New York.

> Absolute Cleanliness — Cuisine Unsurpassed — Telegraph and Long Distance Telephone in House — Elevated Railroad Just Across the Street — Horse-cars to All Parts of the City — Central Location — Right in the Midst of the Theaters and Shops — Baggage To and From 42d Street Depot Free — Every Attention to Comfort,

Rooms from \$1.00 a Day upward.




*Grand Central Depot,* view (above) from the south (with the open tracks dug down into *Fourth Avenue* (later *Park Avenue South*). The name *Park Avenue* was first applied to the stretch extending from *34<sup>th</sup> Street* to *40<sup>th</sup> Street/s* in *Murray Hill* in the 1850s. In 1867, this stretch extended to *42<sup>nd</sup> Street.* The *Union Hotel* (left) between *41<sup>st</sup> and 42<sup>nd</sup> Street/s* on *Fourth Avenue* was conveniently located opposite *Grand Central Depot.* <sup>145</sup>




<u>Above</u>: *Grand Union Hotel, Park Avenue* between *41st* and *42nd Streets*. View of east façade (ca. 1914). *Grand Central Terminal* is partially visible on the left. Designed by architect *Edward Schott* in 1872, the hotel was demolished in 1914 to make way for the *Lexington Avenue* subway. 146



The *Park Avenue Tunnel* passes under *Park Avenue* leading towards *Grand Central Terminal* (left). It once carried the *New York and Harlem Railroad* and later that company's streetcar line and was called the *Murray Hill Tunnel*. Due to the construction of *Grand Central Terminal* and the removal of tracks, the north end (right) was given a steeper approach. The tunnel was originally built as an open rock cut and was completed in 1834, after which the NY&HRR was opened as far as *Yorkville*, to *85th Street*. In the 1850s, the cut was roofed over using granite stringers from the original railroad bed south of *14th Street*, thus creating the present tunnel. The vertical clearance is eight-feet, eleven-inches. The *Lexington Avenue Line* of the NYC subway runs parallel to the Park Avenue Tunnel in two tunnels below it.



Cut-away view (at 34<sup>th</sup> Street and Park Avenue South) showing the two Lexington Avenue subway tubes running north-south below and parallel to Park Avenue South and the Park Avenue Tunnel (outlined). 148



<u>Left</u>: *Fourth Avenue* (now *Park Avenue South*) in 1875 looking north from *32nd Street*. Train exit from tunnel is visible two blocks up at *34th Street*.

<u>Right</u>: *Park Avenue Tunnel* entrance (near 33<sup>rd</sup> Street - during construction of the NYC subway, ca. 1900)

## **The Fuel Factory**

Fotel Relmont New York City

> "How bracklind is this know! The advergheer breather rest and comfast, and the many chamber seem full of undernas. - Longfallow

#### Mama, we will always come to this Hotel, won't we?

WHY, yes, Edith, indeed we will; it is really more delightful every visit and with everyone so attentive your papa is perfectly content to have its come here alone at any time — Aunt Alice and Mara and Uncle Dick make The Belmont their home you know.

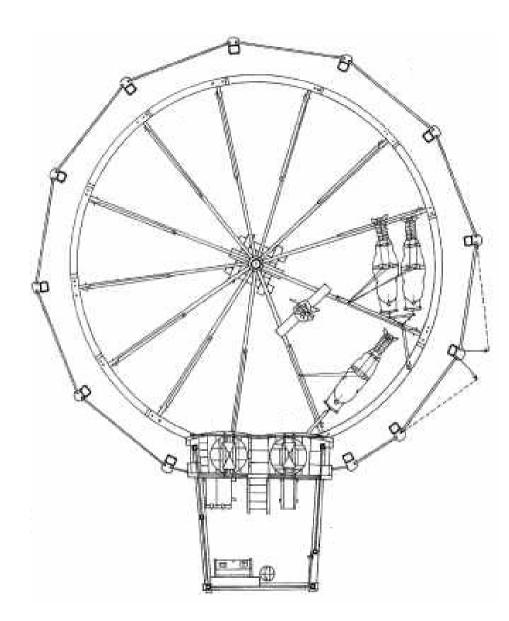
#### Gee! this is some dandy Hotel, all right. Dad says so, too.

YES, Willie—it is all very wonderful and so handy to everywhere – Papa says the service is perfect and that there's something about The Helmont he can't find anywhere else. He surely ought to know.

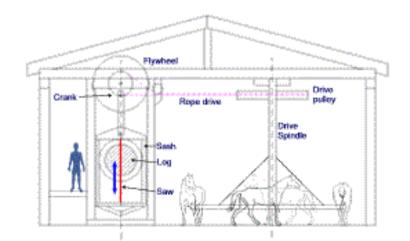
> We would understand you have used by its make you look again The Belmont as your New York house.

HOTEL BELMONT Forty-second Street at Park Avenue (Opposite Groud Central Terminal) NEW YORK II. L. M. Borm, Massaging Director

"...A picturesque annex of the original Grand Central was the Commodore's fuel factory. It was next to a stable that stood where the Hotel Belmont now towers, and consisted of a treadmill operated by horses. This mill cut the wood used in the New York Central's locomotive's. To keep the horses at their drudgery a wisp of hay was hung in front of each one. Now and then the men in charge of the horses would give them a nibble to keep up their appetite..." The New York Times, February 2<sup>nd</sup> 1913



<u>Above</u>: plan of a horse-driven mill <u>Top Right</u>: section through mill

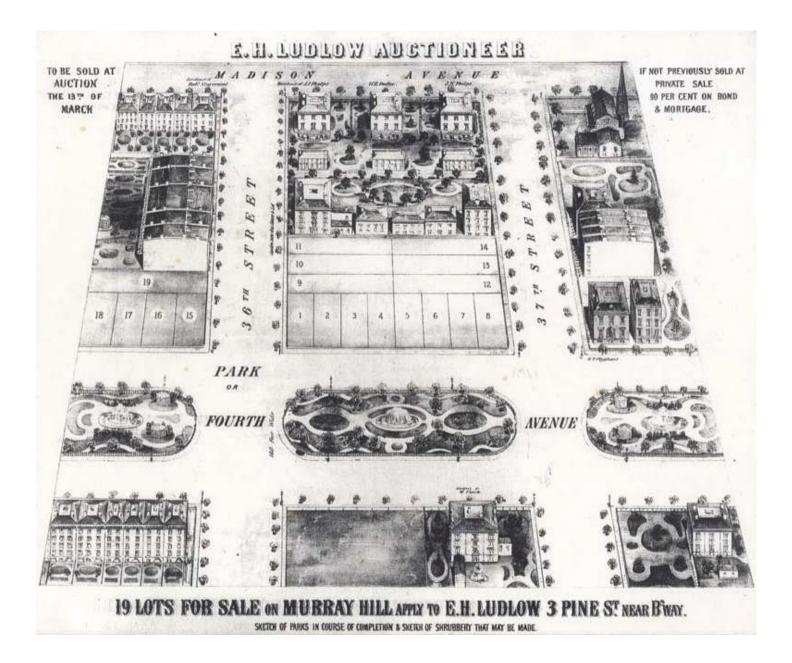


"...One day the Commodore stopped in at his fuel mill. The hay device interested him immensely. As he turned to leave he said to one of the men in charge: 'You'll have to see that you don't run out of hay here. If you should my railroad would go out of business!"

The New York Times, February 2nd1913



<u>Above</u>: horse-drawn street car (ca. 1870s). Horses were used to pull streetcars south of *42<sup>nd</sup> Street* through the *Park Avenue Tunnel* (between *33<sup>rd</sup>* and *41<sup>st</sup> Streets*). A stable capable of accommodating over nine-hundred horses was located on *Fourth Avenue* (between *32<sup>nd</sup>* and *33<sup>rd</sup> Streets*). Steam locomotives ran north of 42<sup>nd</sup> Street and horses were used to power the sawmills that produced wood fuel for the engines. This "fuel factory" (and a storage yard for railcars) was located on land owned by the NY&HRR that became part of the consolidated site of *Grand* 153



<u>Above</u>: auction lot map of 36th and 37th Street/s between Madison and Park Avenue/s (ca. 1860s) <sup>154</sup>




*Park Avenue South*, looking north from 38th Street. GCT and the New York Central Building visible beyond (ca. 1930s) 155

# Part 3

## Lebensraum

## **The Annex**

"The general public little appreciates the work imposed on Railroad officials in handling a passenger traffic that has grown beyond the facilities of the station where it is received. Travelers will rejoice, along with the station and train men of the New York Central Railroad, at the prospect of an addition to the Grand Central Depot which will practically double the facilities and capacity of the present building." New York Tribune, February 19<sup>th</sup> 1884



Left: illustration looking west toward Grand Central Depot (down 42nd Street) with the terminus of the Third Avenue Elevated (a.k.a. "L") spur and Annex connection (ca. 1889). Under pressure for increased capacity, the 1885 Annex added seven tracks (on five platforms) to the depot's existing twelve tracks. Even this expansion would prove insufficient in the years ahead. 159





IXIIXXX


<u>Top Left</u>: the east-side Annex of Grand Central Depot (built in 1885) connected to the Third Avenue Elevated line's Park Avenue spur terminus. The spur ran along 42nd Street to the terminus in front of Grand Central (ca. 1907) <u>Top Right</u>: interior view of the Annex looking west (ca. 1907) <u>Left</u>: Elevated platform at Grand *Central* (ca. 1907)

## **A Sizable Traffic**

"...By the beginning of the eighties the terminal was again in a state of congestion. The suburban business had become a sizable traffic. The station was clogged morning and night, and so the annex, which gave four additional tracks to it and provided for most of the incoming traffic, was built in 1884. But it was not many years before complaints began to be heard again, complaints against the old waiting rooms and the general facilities for handling passengers..." The New York Times, February 2<sup>nd</sup> 1913 "The Grand Central yard is now one of the most crowded in the country...The number of trains here are so great that even with a considerable amelioration of the conditions, the yard movements will still be very heavy. Engines are flying around in so many directions that injuries to employees are somewhat frequent, and no financial obstacles should stand in the way of the substantial abatement of the confusion now existing."

#### The Railway Gazzette

RE: from 1871 to the end of the century, patronage of *Grand Central Depot* increased by 400% with three-hundred trains operating in and out of the depot daily. High-speed trains such as the *Empire State Express* and clever marketing no doubt played a part in the expansion and name recognition of the NY&HRR, but the fact was the depot (also the NY&HRR headquarters) could not handle the volume of trains any longer and expansion became imperative.



<u>Above</u>: "The Steam Locomotive Speed King" - *New York Central & Hudson River Railroad* locomotive No.999 on *The Empire State Express*. This locomotive ran at a speed of 112 mph on May 10<sup>th</sup> 1893. It was the first steam-powered locomotive to operate in excess of 100mph.




<u>Above</u>: the *New York Central* was very proud of its *Empire State Express* (bottom right), the legendary train that set an American rail speed record of 112.5 mph with *Engine No. 999* (top right) in 1893. The railroad was in the process of re-equipping many of their flagship trains through the late 1930s and early 1940s with brand-new lightweight, streamlined trains. The Empire State Express was no exception and the new train debuted with great fanfare on December 7<sup>th</sup> 1941 (left), but the event was overshadowed by more important news of the day). A few of the cars from the Empire State Express survived and were not retired until the mid-1980s with a select few sold to railroad museums in upstate *New York*.



"...As a result of these complaints, in 1900 the station was enlarged to accommodate 60,000 passengers daily. The number of tracks was increased and three stories were added to the building. These changes cost over \$2,500,000..." The New York Times, February 2<sup>nd</sup> 1913 <u>Above</u>: caption: "Elevation of Reconstructed Grand Central Station, New York City"


## Hardly a Trace

"Though the station is not to be pulled down, so far as appearances will go it might just as well be, for all the old towers will be destroyed and the mansard roof taken away, and four stories of red brick and granite composition are to rise on the two stories left standing. Hardly a trace of the old building will seem to remain." New York Tribune, October 3<sup>rd</sup> 1897




In 1898, three floors were added to the Head House (as part of the first phase of depot expansion and renovation) raising the facade to 150feet above street level. Architect Bradford Lee Gilbert chose a French *Renaissance* style for the new façade/s, removing the center tower from the 42nd Street elevation and converting the remaining mansard roof towers to classical "Toutelles" with decorative nine-foot high "Eagles" atop the towers. New fenestration, facade materials and an entrance pavilion gave the station an entirely new, sophisticated elegance that was widely praised. One other important change was made. No longer would it be called "Grand Central Depot," for now on it was to 169 be Grand Central Station.









Distinctive ornamentation by Gilbert included cast-iron eagles (above) with a wing-span of thirteen feet. One was restored and can be seen on the corner of *42nd Street* and *Vanderbilt Avenue* (above & left).

#### 15:86 SHANDAKEN EAGLE

DEDICATED ON SHANDAKEN DAY, AUG.23 RD. THIS SCULPTURE ORIGINALLY STOOD HIGH ATOP ONE OF THE TOWERS OF GRAND CENTRAL STATION IN N.Y.C. AT THE TURN OF THIS CENTURY.


INITIALLY COATED WITH WHITE CEMENT THE CAST IRON EAGLE WAS RESTORED WITH A PROTECTIVE BRONZE SURFACE AT THE PHOENICIA FORGE.

THE EAGLE WAS DONATED TO THE PEOPLE OF THE TOWN OF SHANDAKEN BY DAVID & GILBERT MCLANE,





<u>Above</u>: exterior view of *Grand Central Station* (upper left), east-side Annex (upper right) and trolley line (ca. 1909) <u>Left</u>: Grand Central firemen posing at the fire station (ca. 1910). Note the *Train Shed* in view behind.



<u>Above</u>: a cutaway of *Grand Central Depot* showing the plan for new subway tracks below (ca. 1901). In 1899, the entire facade of the depot was rebuilt expanding it from three to six stories.



Above Left & Right: crowds of passengers preparing to depart for their summer vacation and porters outside the station Left: trunks piled up in *Grand Central Station's* baggage facility (ca. 1910). The depot could handle 9K suitcases and trunks each day. In contrast, the new terminal (1913) would be able to handle 16K pieces of luggage each day. <sup>176</sup>

AALAALAALAALAALAALAA

## The Taming of the Crowd

### "It is a remarkable fact that although New York is the second largest city in the world it has but one railroad terminal station within its boundaries...The enormous volume of traffic which Grand Central Station has to accommodate has for many years proved too much for the capacity of the

### station yard"

#### Scientific American, December 1900

RE: the updated station also included many interior refinements. A year after *Bradford Gilbert* (architect of NYC's first skyscraper; the *Tower Building* of 1889) completed the exterior changes, architect *Samuel Huckle, Jr.* began work on the interiors.

"...has considerable terrors, for which every way the eye turns, a brazen Moloch comes snorting and puffing, ready to crush out the life and hurl away the mangled body of the unwary or the frightened...One among numerous witnesses attesting to the inconveniences and outrages suffered at the Grand Central Depot stated that the passengers 'are passed in like hogs. Just before the train starts—sometimes only ten minutes, the doors are opened and there is a scramble pell mell. Hats are knocked off, people kicked in the shins, trampled on the toes and pushed this way and that. I have seen women treated shamefully in that way. I have known them to be left-behind for two trains after they have been waiting a whole hour, but could not get through the gate..." The New York Times


RE: the original interior of the depot did nothing to manage the crowd which mimicked their erratic patterns of movement on the street. In the depot, where passengers were confronted with the powerful and dangerous locomotives, it was necessary to impose a means of crowd control that was effective and as inconspicuous as possible. <sup>179</sup>

## **An Ordeal So Dreadful**

"The waiting rooms constituted an ordeal hardly second to that of the tunnel itself, a waiting in rooms crowded to the limit, heated to more than the temperature of the outer air and not ventilated at all...It was an ordeal so dreadful that the experienced shirked it at almost any risk"

The New York Times

RE: the original, individual waiting rooms of *Grand Central Depot* 



"New York is to at last have a genuine 'Union' station...instead of three cramped waiting rooms, separated from each other by brick walls, there will be one spacious, high-ceiled, properly lighted modern waiting room, wherein travelers bound eastward, westward, or northward may buy their tickets..."

The New York Times, August 30th 1897

<u>Above</u>: caption: *"The General Waiting Room – The Largest in the World – Looking Northeast"* The illustration of *Bradford Gilbert's* barrel-vaulted waiting room (left) appeared in *Harper's Weekly* in 1897. It was very similar to Gilbert's 1892 design for the *Rotunda* of Chicago's *Illinois Central Station* (right).



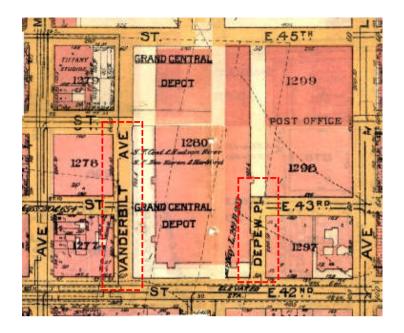
<u>Above</u>: renderings by architect *Bradford Gilbert* of the new *Grand Central* <u>Station</u>, (1897);

<u>Top</u> - bird's-eye view of the remodeled station (from the balcony of the *Manhattan Hotel*)

Lower Left - east-end of the general waiting room

Lower Middle - a corner in the women's room

Lower Right - the general waiting room



In 1900, Huckle created a "unified" waiting room replacing the three individual, separate waiting rooms into one great hall measuring 100-feet by 200-feet with a 50-foot high vaulted ceiling (precursor of the waiting room to come in the new terminal) featuring rocking chairs and fireplaces. A *Rotunda* flanked by consolidated, centralized ticket counters with ladie's waiting and retiring room/s were part of the new space. An emigrants waiting room (in the Basement): *"…relieved the main waiting room and rotunda of this class of passengers."* Improved circulation aided "pedestrian flow" (to accommodate the increased passenger traffic). A fifty-foot wide passenger concourse between *Vanderbilt Avenue* and *Depew Place* (named for U.S. Senator and NYCRR president *Chauncey M. Depew*) connected the waiting rooms and train platforms. Gates were used to separate the concourse from the tracks creating a well-defined transitional space between the street and the trains.

"The new waiting room, opening to the public today, will be larger than the three old passenger rooms put together, its dimensions being 200 by 100 feet. As it is nearly 70 feet high and finished entirely in marble and white stucco, with a glass roof, it will be much lighter and more airy than the old rooms, which were noted for their gloomy and generally dismal appearance."

The New York Times, October, 18th 1900



<u>Above</u>: Grand Central's new, unified *Waiting Room* (ca. 1904). Putting people through the same procedures and processes in an orderly manner helped to synchronize the crowd making it more manageable. Gilbert's successor; *Samuel Huckle, Jr.,* revised the uniform waiting room's ceiling to be flat rather than the barrel vault Gilbert proposed in 1897.

"Anybody could before that have admired the spaciousness of the new arrangement, but nobody could have said with authority whether it was or was not adequate to its purpose" The New York Times, 1901

RE: at 16K square-feet, the renovated *Grand Central* had the largest RR station waiting room in the world, exceeding Boston's *South Union Station* by 1K square-feet. Even so, by 1901 the volume of trains handled each day had increased three-fold from the early 1870s.

## **The Black Hole of Calcutta**

"...Yet these facilities, imposing as they seemed at the start, soon proved inadequate. There were many reasons. On was, of course, the rapid increase of population in New York and vicinity. Another, and perhaps most important, was the immense growth of the suburban traffic. More than a million commuters come into New York every morning from points within a radius of twenty-five miles, and a considerable part of this human stream pours through Grand Central. It must be handled quickly and without interference with the through business...To the congestion of traffic was the added discomfort from the use of steam engines. This was especially obnoxious and dangerous in the tunnel. Sentiment developed for the electrification of the roads using the station .... "

The New York Times, February 2<sup>nd</sup> 1913


"The thousands who daily travel through the Park Avenue tunnel on railroad trains are the victims of unspeakable tortures. Let a car with doors and windows tightly closed stand in the burning sun for an hour or two until to its inmost recesses it is quivering with heat, then crowd it full of perspiring humanity, keep the doors and windows closed and drag it through several miles of hot, smoky, gas reeking tunnel, and you will have a pretty effective imitation of the Black Hole of Calcutta. And that is what thousands of people have to endure daily in the heart of the greatest city in the Western Hemisphere, and on one of the greatest, richest and most progressive railroads in the world. It is a state of affairs calculated to arouse mingled feelings of indignation, pity and amazement."

*New York Tribune,* July 2<sup>nd</sup> 1901

## **The Daily Tortures**

"the tortures daily inflicted upon large numbers of persons within the peace of the State of New York by taking them through four miles of the mephitic atmosphere of the tunnel from Grand Central Station to the Harlem River...The work will not be complete until something is done to make traveling through the long Park Avenue tunnel less to be dreaded. In hot summer weather the thought of going through that hole in the ground hangs like a disheartening sword of Damocles over the mind of the poor commuter all day long and burdens his dreams at night. It is not pleasant in winter. But if the locomotive engines between 42<sup>nd</sup> Street and Mott Haven were driven by electric power and the interior of the tunnel were brightened by paint or kalsomine and illuminated by electricity, the traveler would have nothing more to complain of. The property owners along Park Avenue would be glad too." The New York Times

RE: 1901 editorial





# **Catalyst for Change**

"...In January, 1902, conditions were crystalized by an accident which occurred in the tunnel on a snowy morning, owing to the inability of a train engineer to see signals on account of the smoke from a locomotive ahead..." The New York Times, February 2<sup>nd</sup> 1913 RE: the January 8<sup>th</sup> 1902 fatal crash in the Park Avenue Tunnel

### TUNNEL WRECK PARALLELED BY THE DISASTER OF 1891.

## FIFTEEN KILLED, THIRTY-SIX HURT TUNNEL EVILS CONDEMNED. TUNNEL DEATH LIST GROWS

### STEAM SCALDS VICTIMS BURIED IN THE WRECKAGE.

Locomotive Telescopes with Two Rear Cars in Park Avenue Tunnel—Scenes of Horror.

### TRAPPED UNDER ENGINE AND ROASTED BY STEAM.

19 KILLED, 40 HURT IN TUNNEL WRECK; ENGINEER DID NOT HEED SIGNALS.


### ENGINEER WISKER HELD CRIMINALLY NEGLIGENT.

## INQUIRY INTO DISASTER BEGUN

### THE MAYOR BLAMES STEAM

HE THINKS ELECTRICITY SHOULD BE NEW-ROCHELLE USED IN TUNNEL-OFFERS HIS SERVICES. MOURNING

### TUNNEL AT FAULT, EXPERTS FIND.



15 KILLED, 35 INJURED IN N.Y. CENTRAL TUNNEL CRASH.




### ENGINE PLOUGHED INTO CROWDED TRAIN AHEAO.

Whete Plains Local on New York Catral Steach Rear Cat of South Normalk Thins, Killing Filteen and Injuring Thirty-free-Encaping Steam and Indiang Water Added to the filterna.



Berough Desident Talies Penneal Charge of Cratral Tasses, Chairing Anthony Under Pervision of New Charter-Thinks Bystein Net Emphysics in Blans. -STELAM MUST GOT 15 THE OWTHID DOMAND NOW. "The tunnel, the dreadful smoke-filled tunnel, against which all New York has long stormed and protested, is responsible for the murderous collision of yesterday...the engineer of the Harlem train could not see the signals in the thick atmosphere of the tunnel filled with the steam and smoke. It is unlikely that anybody could have seen them. Having no warning that the train ahead of him had come to a standstill, the Harlem engineer ran as if he had a clear track, and the collision and slaughter resulted."

The New York Times, January 9th 1902



## **The Morbidly Minded**

#### VICTIMS OF PARK AVENUE TUNNEL DISASTER.



H. FRANKLIN CROSBY.

Mr. Crosby was twenty-four years old, and a son of Horace Crosby, of No. 38 Trinity place New Rochelle He was a clerk in the American Locomotie Company



MRS. A. F. HOWARD Mrs. Howard was the only woman killed in the wreck. She was the wife of William Howard, a manufacturer, father, mother and sister at No. 13 who was killed with her.

VICTIMS OF THE WRECK




MISS MARGARET MAYERS. One of the Injured.



CHARLES B. MARS. Mr. Mars was thirty-four years old. unmarried, and was chelf clerk of the Import Division of the New York Custom House. He resided with his Lafayette street, New Rochelle.

AT VARIOUS HOSPITALS



H. G. DIMON. Mr. Dimon was thir y-eight years old. He was assistant general manager of the American Bridge Company, at No. 100 Broadway. He leaves a wife and five children.



ERNEST F. WALTON.

Mr. Walton was thirty-nine years old, married, and a member of the firm of De Coppett & Doremus, brokers, at No 30 Broad street.



"...The scene of the calamity in the tunnel continues to exercise a strange fascination for the morbidly minded. All night long, although there was absolutely nothing to be seen but the bare, dark opening of the tunnel, a curious crowd lingered around the spot and discussed in awe-struck whispers the fatality which had wiped out fifteen lives and injured scores of men and women." 200 The Brooklyn Daily Eagle, Jan. 9<sup>th</sup> 1902

## NEW ROCHELLE **GRIEF-STRICKEN**

Dead, Dying, Maimed and Injured Belonged There, and Fifty Families Felt the Horror of the Tunnel Collision.

#### ANXIOUS THRONGS AT **TELEGRAPH OFFICE**,

Lists of Victims Scanned for News of Relatives-Many Missed Probable Death by Failure to Catch the Train-How Some Lucky Ones Escaped Injury.

New Rochelle is a city of mourning. In every quarter are the homes of the dead who met their doom in the last car of the wrecked train-the New Rochella car, so called because it was never unlocked until the train reached that station.

Fifteen families have been bereaved. More than twice that number have members wounded, scalded or badly shocked by the collision. During all of yesterday and last night the community endured grief too profound for speech. Shrauded in snow and steeped in slience, it seemed last night literally a city of the dead

All day long men and women, generally lightly clad, as they had hastened from their homes upon first hearing of the disaster, besieged the telegraph office in the railroad station, begging for news as families beg at the War Office after a great battle. Many of them walted for hours before they had any definite tidings, and often the news they finally heard was of death.

After a few hours those least wounded in the wreck began to arrive from New York, pale, bandaged, too shaken for speech.

#### First News of Wreek.

The first news of the wreck reached New Rochelle in messages from survivors to their families. This was at 8.45 A. M.: "Don't worry. I was not hurt in accident," was the form of most of them. ' Telegraph' Operator Waterbury could not understand these despatches, which came swarming by dozens over the wires in his office in the railroad station.

### **IDENTIFYING THE DEAD** AT THE POLICE STATION.

Heartrending Scenes When Friends and Relatives of Victims Called There-Some Had First Made the Round

#### of the Hospitals in Quest of Missing Ones.

Sister Missed the Train.

fathers and brothers and husbands were

Then came calls over the long-distance

telephone asking him to send messen-

gers to various families requesting them

ing:

Waterbury received presently a message from Superintendent McCoy say-

"There has been an accident in the

tunnel, Several killed. Will furnish names as soon as possible." Soon the

sounder began to tlek off the names of the killed and the wounded. Fast as

he received them, the operator placed

the lists on the counter of his little office, and presently they were scanned

once, and presently any works scattered with one another for a chance to set near the fatal roll. As if by magic, the awful news seemed

As if by magic, the awful nows seemed to flash instantaneously to all parts of the dety. The little telegraph office was the indexione that drew eager question-ers from every side. The means, the eries of agony wring from these people were heartrending. The telephone lines were soon so con-sested that the day operators had to send for the night men to als in han-celling the frantic calls for New York. So great did the rush heaving tothalbent

so great did the rush hesime that con-nections were made in many roundatout ways, and for a time practically all business by telephone (rous baints East was at a stop through New Recholls cannecting with the Rantorn cilies and then back to New York over the direct wires

People Rend of the Horror.

Beople Read of the Horror.
Shortly before 10 o'clock the first extra transmission of the excitoment. They were snapped up in a first as some as the excitoment. They were snapped up in a first as some as the excitoment. They were snapped up in a first as some as the excitoment. They were snapped up in a first as some as the excitoment. They were snapped up in a first as the excitoment. They were snapped up in a first as the excitoment. They were snapped up in a first as the excitoment. They were snapped up in a first as the excitoment. They were snapped up in a first as the excitoment. They were snapped up in a first as the excitoment of the excitoment and interest as a first as the excitoment and the excitoment for the excitoment for

mont later some one read aloud from Operator Waterbury's builtetin of the dead the name of Harry Crosby. His staters fainted, The stricken father fainted, too. Friends revived them and helped them 'o a cab in which they were taken home. What added to the polgramcy of the Crosbys' grief was the recent death of Norman, Harry's elder brother, who fought through the

elder brother, who fought through the Santiago campaign with the Seventy-first Regiment, fol ill with typhoid fever at Montauk and died in St. Luke's Hospital in this city.

not among the rows of dead, and were stricken with grief when they saw what they dreaded to find. Friends and relatives of the induced where the victims had been taken. Seven the took, and came on the where the victims had been taken. Seven the took, and came on the eral hours changed here.

Itailroad Offered to Aot.

Friends and relatives of the indured in the train with new direct out where the victims had been taken. See the pole of the taken and came on the taken. See the pole of the taken and came on the taken are an work of the taken are taken. See the taken are taken ar

It was a two minitors observe it was the first of the boddles was brought to the station-house in a patrol wagon. As fast as the boddles arrived they were car-ried into the prison part and laid out in cells, presenting a spectacle that shock the nerves of the oldest palled

h-solutals without inding his wife among the injured. Miss Edina Weample, of No. 15 Gram-ery Park, a fashionakity dressed young woman, rushed into the station-house at 1. St., Okeniy angitalet. She asid that is the statistic state of the station-house and that a card bearing her varies and that a card bearing her varies and that a card bearing her inter an delehonen sumber was found in his mocket. Miss Wemple wont to the plower Hoapital, where sho Assumed is no state and was there. Then she went to the East Fifty-first Stre-tics, but the police were unable to help ber, and she left, much bewildered and warfed. Widow Arrived Half Falsting. monk the nerves of the oldest nulleemen.
The effects of the victims, clothing, nores, pocketiousis and trinkein also were brought to the station. All other station were brought to the station, all other can be clothing.
Bo fast did the news spread and so the station of the statistic set of the st

Widow Arrived Haff Falating. Mrs. Theodore H. Filardo, widow of another with the filardo, widow of the second the second second second training condition. Friends of Mr. Fi-serie had identified the body earlier in the day and had it removed to a methobaring undertaking shop. Half a dozen men partly identified Mrs. Howard before the positive iden-tion was terribly mangied and reac-nition was only made possible by her-cicle They and been stitus gide wide. They had been stitus gide we had but their bodies were found far hapari.

Reilroud Offered to Act. General Manuaer Franklin, of the Har, International company would route the second seco

#### HURLED TO CAR ROOF. PINIONED BY CUSHIONS.

#### Young George Fearing's Escape from Instant Death Little

Short of Miraculous- Ihrilling Stories

#### Told by Survivors.

Told by Survivors. "Tell you the settory of how it bat-penedt". Why, gladily, i am only to the settory of the

paid litle attention. "Then there was a heavy thud, Heaven

<text><text><text><text><text><text><text><text><text><text><text><text><text><text><text><text><text><text><text>

201

Saved Lives by Leaping.

#### Widow Arrived Half Fainting.



"This stricken city, although still in the shadow of grief, has today recovered somewhat from the paralyzing shock of the railway tunnel disaster in New York, and is awakening to a sense of intense indignation. As slowly the harvest of death reaped in the hole under the New York streets is being garnered in the homes of New Rochelle, the townsmen of the dead and the maimed are beginning to ask each other not how this thing occurred, but why...Business in this city, which was suddenly paralyzed yesterday upon receipt of the story of death and mutilation, has not yet been resumed to any extent. It will not be until the undertakers' wagons cease their trips from the little railway station. The telegraphic congestion at the station has been relieved. An army of wives and sisters and parents of those who were injured in the wreck are by this time in New York, scattered about the various hospitals, watching by the bedside of their loved ones, so that today the telegraph gave way in importance to baggage master, whose duty it was to receive the dead...At a meeting of the Taxpayers' Alliance of the Borough of the Bronx, held on Wednesday evening, resolutions were unanimously adopted expressing indignation that the accident in the Park Avenue tunnel should have been possible, and calling upon the officials of the State and city to see to it that those responsible for the disaster be punished and that the railroad company be compelled to take steps to improve their terminal facilities." 203 The New York Times, January 10<sup>th</sup> 1902

## Telescoping

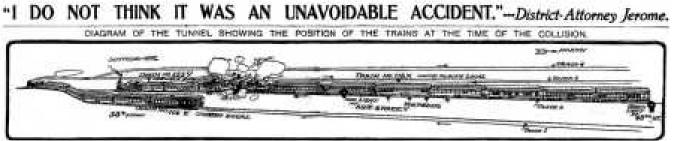
"Fifteen persons were killed and two score severely injured as a result of a rear-end collision in the Park Avenue railroad tunnel, at Fifty-sixth Street, yesterday morning at 8:20 o'clock. Unaccountable blunders of an engineer, who disregarded signals, which he says he did not see, are held to be responsible for the accident - the worst railroad disaster that ever occurred on Manhattan Island...That a terrible tragedy had occurred was evident immediately. Above the hissing of escaping steam could be heard shrieks and groans of pain. There was a din of breaking glass and crackling woodwork. The boiler of the engine was inside the wrecked car. Dead and wounded were on each side and in front of this boiler, filled as it was with boiling water and steam. The force of the engines' impact had telescoped the rear car on to the car ahead. The passengers who were sitting in the forward portion of the car, therefore, were pushed backward. Those sitting in the rear were plunged upward and forward. Only a space of some nine feet remained between the headlight of the engine and the platform of the second car...The damage done to those in the rear train and in the forward cars of the Danbury train was largely due to fright. A few were bruised or cut, but many fainted and suffered severe nervous shocks. As soon as could be, the men who maintained presence of mind opened the doors of the other cars and enabled the passengers to alight. The tunnel was so filled with fumes, however, that little could be seen one 205 way or another ... " The New York Times, January 9th 1902

"...Most of the death, injury, and damage was wrought by the engine of the White Plains train, which plunged into the rear car of the motionless train and was driven through to the middle of the car, smashing the seats and furnishings and splitting the sides as it moved forward. The victims either were mangled in the mass of wreckage carried at the pilot, crushed in the space between boiler and car sides, or scalded by steam which came from broken pipes and cylinders."

The Chicago Daily Tribune, January 9th 1902

"The disregarding of block signals by the engineer of a train was responsible for a collision in the New York Central tunnel today and resulted in the death of fifteen persons and the serious injury of sixteen others, at least two of whom are not expected to survive. John Wisker, the engineer is under arrest, bail being refused, pending full inquiry into the disaster. He is in a state of collapse, and the only explanation he can give is that he was trying to make up lost time when his engine plowed its way through the crowded passenger coach of a train which had stopped in the tunnel..." The Chicago Daily Tribune, January 9th 1902





John M. Wisker (left) – the engineer driving the train, was put on trial for manslaughter for causing the gruesome tunnel crash which occurred on January 8th 1902. From the start, he was blamed for the wreck. Newspapers questioned his experience as an engineer and he was even held in jail for a short time. Newspapers described some victims as boiling to death from the steam of the engine. "Telescoping" was the term used to describe the crash. The force of the crash caused the cars to collapse into one another whereby one car slid inside the one in front of it. On April 25<sup>th</sup> 1903, Wisker was acquitted. The tunnel had been built in 1876 as part of the remediation of the grade-crossing problem. Low visibility in the darkness and, especially, the smoke from coal-burning locomotives made the tunnel extremely hazardous. Prior to this incident, Park Avenue Tunnel accidents had occurred in 1891 when six people were killed and in 1882, when two people lost their lives.

## TUNNEL AT FAULT, EXPERTS FIND.

Engineer Wiskar to Be Bailed as a Result of Discovery that New York Central Torpedo System Is Defective,

The experimental trip taken on an observation engine through the Grand Central tunnel to-day showed that the smoke and steam obscure signals and that the system of warning engineers by torpedoes is faulty.

In view of all this, Assistant District-Attorney Garvan has reported to District-Attorney Jerome that Engineer Wiskar cannot be held for a greater crime than manslaughter.

Mr. Jerome announces that he will not oppose a motion to admit Wiskar to \$10,000 bail.

Several of the victims of the accident were buried in New Rochelle to-day. Arrangements are under way for a mass-meeting of the citizens of White Plains, New Rochelle and Mount Vernon to protest against tunnel conditions.

The Assembly will be asked to pass next Monday night a resolution on the disaster. The Board of Aldermen will be asked next Wednesday to order the use of electricity in the tunnel.

To his pastor, the Rev. B. H. Burch, Engineer Wiskar said:

"We passed an outgoing train which passed at my right. The smoke densely filled the tunnel so that I did not see any green or 'distance' light. I heard no shout from my fireman. As I could not see ahead I thought it best to put on the brakes. I did it for safety's sake. Engineers are expected to get their trains in on time." "District Attorney Jerome continued his official investigation today into causes of the disaster in the New York Central tunnel yesterday afternoon, which caused the death of fifteen persons and injuries to at least forty. A number of employees of the railroad company was summoned by the district Attorney to appear before him..." The Brooklyn Daily Eagle, January 9<sup>th</sup> 1902

Testimony at Trial of Wisker for New York Central Wreek-Fireman Filer's Evidence.
 Testimony at Trial of Wisker for New York Central Wreek-Fireman Filer's Evidence.
 The testimony of several witnesses for the realing to go you can be them?
 Wisk do you took for these openings in the testimony of several witnesses for the trial of a New Pochelie expression of the Suprement of the Criminal Branch of the Suprement of the Suprement of the Criminal Branch of the Suprement of the Supreme

in the roof when the signals failed.

Wisker's fireman, Filer, took the stand in the tonnel. Wiskin in the providing and testified that on the morning of the wreck he had not been able to see the sig-milted that. In the tonnel before their origine was in the tonnel before their origine was other passengers were putting forth their right on tog of them. He said Wisker had been to examine the brakes on toil him he had not heard him call our his car, and that he had found they had "Green" at Sixly-third Street, and hiles the train was goile street, end half the train was goile stable with the the stable of the train the train was goile stable of the train was goile stable of the the train was goile stable of the the stable of the the provide the the had row through the train with the single stop, and had stop all the signals that morning."

heir bearings in the tunnel from the holes wis asked. a the roof when the signals failed. Wisker's fireman, Filer, took the stand in the tunnel.' was his mirth-provoking

"I feel as if I were in a dream, I am dazed. I cannot understand it. I do not place the blame on anybody." Engineer John M. Wisker

"...Is it true,' asked Mr. Moss on cross-examination, 'that on foggy days you have to be right on the signal lights before you can see them?' 'Yes, that is so' was his reply.

'Why do you look for these openings in the roof as landmarks?'

'Well, you have got to use them in a fog' came the answer. 'You have to know them, else you cannot run through the tunnel. I found out about them from other engineers, and an old engineer can never get lost in the tunnel..."

RE: exchange between *Thomas F. Doherty*, engineer of the express train that had arrived at Grand Central safely that morning with defense attorney Frank Moss. Wisker was on his first trip through the Park Avenue *Tunnel* the morning of the crash. 211

**RE: excerpt from newspaper article (above left)** 

## ENGINEER WISKER ACQUITTED BY JURY

He is Not to Blame for the Park Avenue Tunnel Wreck and Seventeen Lost Lives.

"We, the jury, find John M. Wisker net guilty."

day before Justice Scott in the Supreme Court in the case of Engineer Wisker, him. who was in charge of the White Plains local, which ran into a train of the New York, New Haven and Hartford Railroad in the Park avenue tunnel on He is charged with recklessness amount-Jan. 8, 1902, killing seventcen and injuring many more.

who knows what I suffered during ion whether there might have been those two hours the jury was out." said Engineer Wisker afterward. "I want to thank all my fiends for what they have done for me, and particularly the newspapers, which saw at a glance the right and wrong of it, and treated me fairly.

"I am going away for a while at least. I am thankful to say that plenty of persons have come to my aid and befriended me since I got into this trouble. I thank them all."

The engineer could not restrain his amotion, and the tears streamed down his face. His clothes hung loose upon him. He is but a shadow of the big sturdy fellow who was arrested the day of the fatal collision in the Park avenue tunnel.

The verdict was popular. Only the repeated raps of the gavel of Justice Scott succeeded in quelling the demonstration of approval. Only two ballots were taken. The first one showed ten for acquittal and two were blank. On the second ballot all of the jurors were rccorded for acquittal.

Wisker's wife sat by his side during That was the verdict returned yester- the closing scenes of the case yesterday. When the jury went out the nale-faced n an trembled, and his wife comforted

Justice Scott said in charging the jury; "The charge against Wisker is not one of moral turpitude, but of neglect. It is lot charged that he had a wicked mind. ng to culpable negligence. You must cmember that the defendant here s the only person arraigned. You "God is the only one besides myself ire not concerned with the quesome other person or officers of the railvay company responsible for the terrible leaster. This is not an action against he ratiroad company for damages."

When the foreman of the jury ancounced the verdict Wisker whispered udibly: "Thank God!"

Hundreds of trains arrived at *Grand Central Station* daily at a rate of one every forty-five seconds in 1902. At first, the engineer of the crashing train was blamed for the accident. He had missed several signals and slammed into the train in front of it whose two rear cars were reserved for New Rochelle passengers (it was waiting in the tunnel for a platform). Fifteen people died as an immediate result of the crash and several others died in the hospital shortly thereafter. However unfortunate the deaths were, they were not in vain for they provided the final push for electric service on the line and, ultimately, led to the replacement of Grand Central Station. It would be reborn as the Grand Central *Terminal* in early February 1913. The new terminal, with its two levels, would be able to accommodate many more trains than its predecessors and use electric rather than steam powered engines. The first regular service on the new electrified line ran to White Plains in 1910. 213

### ENGINEER WISKER DROWNED.

Man Accused of Responsibility for Park Avenue Wreck Falls Off Pier.

John M. Wisker, 40 years old, of 314 East 157th Street, the engineer who was charged with being responsible for the New York Central wreck in the Park Avenue tunnel several years ago, whin a number of people were killed, fell into the North River from a pier of the Curtis-Blaisdell Coal Company, at Fortleth Street, yesterday and was drowned. He had been employed on a coal-hoisting engine at the pier.

Wisker's engine was near the end of the pier, and while a gang of laborers was busy at one of the decks he was seen to fall from the stringpiece. Several men jumped into the water after him, but when they finally got him out he was dead.

Wisker was indicted for manslaughter in the second degree on April 28, 1902, in connection with the wreck of the train of which he was engineer, in the Park Avenue tunnel, just south of Fifty-eightn Street. It was charged that he ran his train past signals at Sixty-third and Fifty-eighth Streets, and just below the latter point smashed into abother train. Several persons were killed and many injured.

The case was prosecuted by Assistant District Attorney Rand and the prisoner was defended by Frank Moss. He was acquitted,



She: "Jim and I hope you'll have a pleasant journey, mother" Jim: "Yes. Just think, in seven minutes from now you'll either be safely through the tunnel, or else be lying somewhere mangled beyond recognition" **RE: caption for a magazine** cartoon (left) entitled: "At the Grand Central Station" – April 17<sup>th</sup> 1902


#### **The Real Keynote**

"...As a result a legislative act was passed at Albany requiring the railroads, after a certain date, to operate their trains by electricity through Park Avenue. Now that electrification was mandatory, fresh impetus was given to the plan of reconstructing the terminal. Here we reach the real keynote of the whole project, for without electrically hauled trains the improvement could not have been developed along the broad and original lines that mark it..."

The New York Times, February 2<sup>nd</sup> 1913

RE: after the January 1902 accident, there were calls for the NYCRR's management to be prosecuted for manslaughter and/or be barred from entering *Manhattan* all together. At the very least, they would be required to use their *Mott Haven* yards in the *South Bronx* as the terminus instead of *Grand Central* if they continued to use steam locomotives. Electric train service was first introduced on a main line of the *Baltimore & Ohio Railroad* in 1895 and in 1899, the NYCRR had contemplated but never implemented an experimental trial of electric trains. Now, in the aftermath of the tunnel calamity, there was a fresh and urgent motivation to replace their steam engines with electric locomotives.

## **A Civilized City**

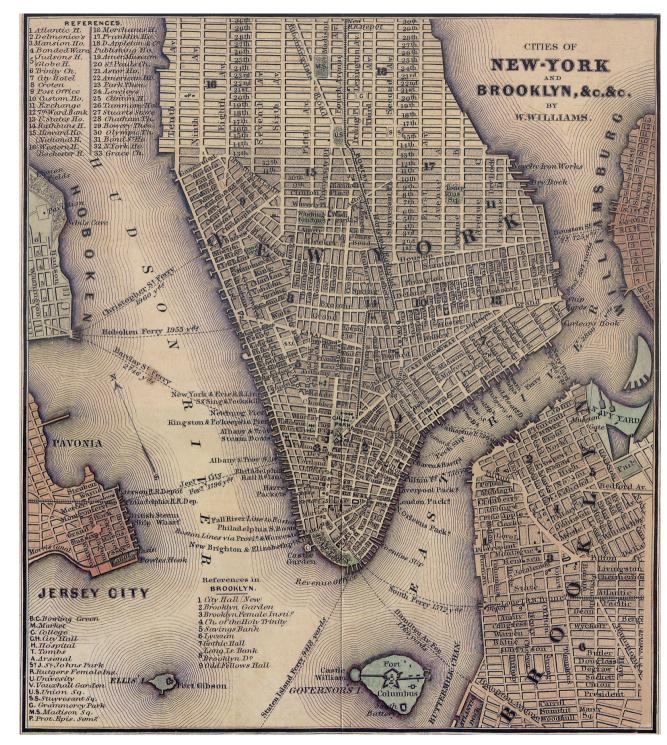


Paris is a civilized city...A piece of ground on the river front happened to come into the market, and electrical development, allowing of electrical traction, synchronized with this opportunity. The result is that the railway has built a station which is one of the architectural ornaments of Paris, on the Quai d'Orsay...Would it not be within the financial power of the 'Vanderbilt system' to send a competent electrical engineer out to Paris to find out just how this feat has been performed which the system keeps on repeating is beyond the power of man?"

The New York Times, November 7th 1901

<u>Above</u>: exterior of the *Quai d'Orsay Terminal, Orleans Railway, Paris* (left) and interior view of platforms with electric locomotives (right) 219

### **A Tough Act to Follow**

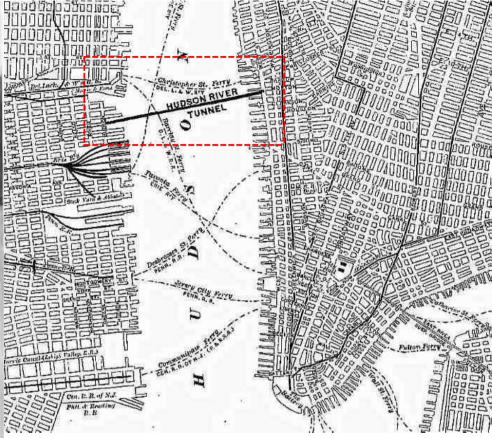


Left: Lower Manhattan, Brooklyn, Hoboken and Jersey City ferry lines (1847). Direct access by train to Manhattan was limited to trains crossing the Harlem *River* from points north of the New York City. The Brooklyn Bridge (1883) provided the first train service across the East River. Ferries provided the main of means accessing the city from points east, west and south of the city until tunnels connected New Jersey and Long Island 221 to Manhattan.

On December 12<sup>th</sup> 1901, *Alexander Cassatt* – president of the Pennsylvania Railroad, the NYCRR's main competitor for passengers traveling west, announced their plans to tunnel under the Hudson (a.k.a. "North") River providing direct electric train service into the west-side of Manhattan. The terminus would be a grand, eloquent edifice designed by McKim, Mead & White based on the Roman public baths built by Emperor Caracalla: Pennsylvania Station. Bounded by Seventh and Eighth Avenue/s (east-west) and 31st to 33rd Street/s (north-south) it would occupy two full city blocks. Tunnels under the *East River* would provide a connection to the Pennsy's Long Island Railroad and their Sunnyside (Long Island City) train yard. As well, the New York Connecting *Railroad* with its planned tunnel under the *Narrows* (never realized) and Hell Gate Viaduct/Arch (1917) would provide passenger train service to the northeast. Opened in 1910, the station and the sets of tunnels cost \$114 million. It was torn 222 down in 1963, sparking the preservation movement.

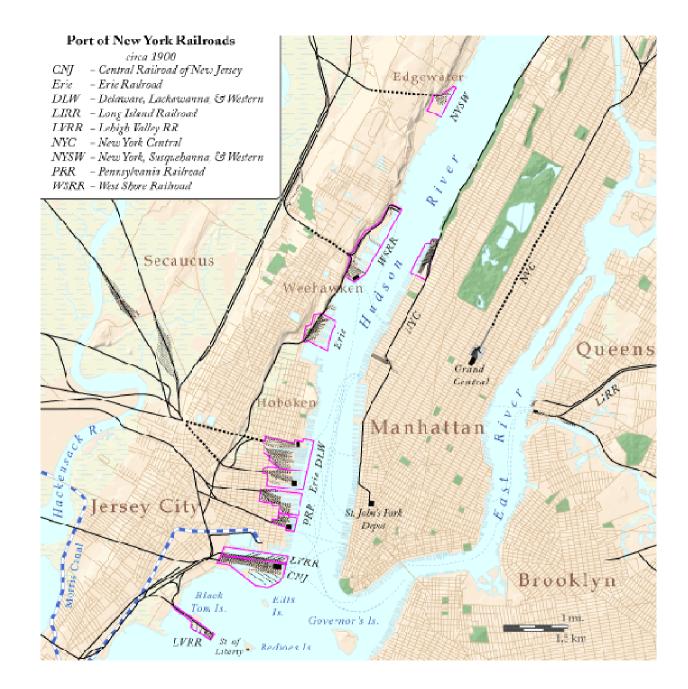
DE TRERES TO BE A BLOW YOU CAN COUNT ON A FULL CARG FROM THE HUDSON TUNNEL. We done appoint the Mutuch weter.



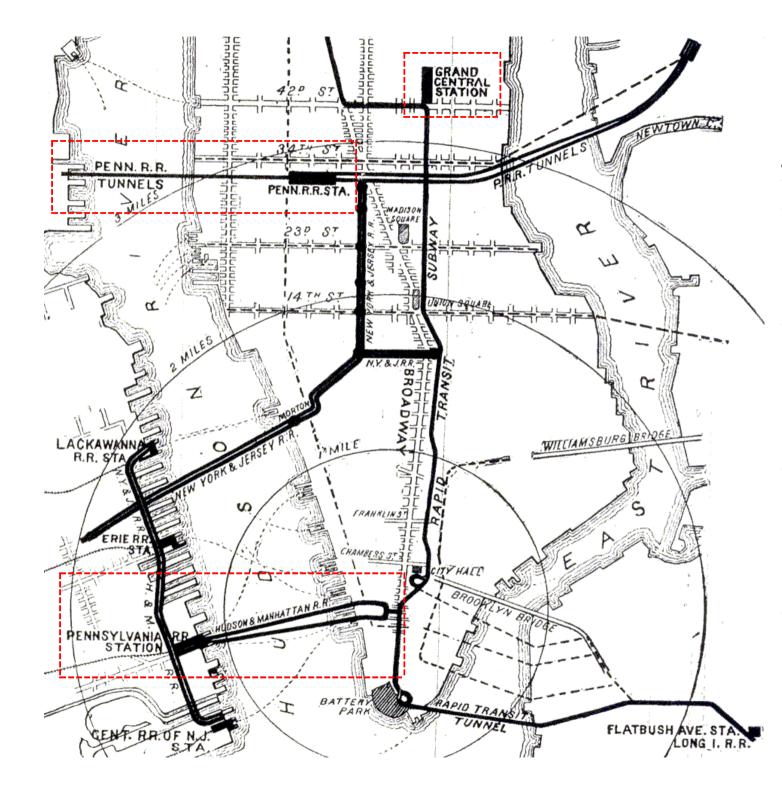


<u>Above</u>: map from the late 19<sup>th</sup> Century showing the route the first attempt at tunneling was to follow. Also shown are the existing ferry routes between *New Jersey* (left) and *Manhattan* (right)


<u>Left</u>: a twenty minute ferry crossing sometimes stretched out into an hour or longer when bad weather set in. The "Hudson Tunnel" would give passengers a safe, reliable and comfortable crossing.




"Port of New York Railroads circa 1900"



Left: map showing the New Jersey tunnels and their relation to NYC's "Rapid Transit Subway." The twin tubes of the Hudson & Manhattan RR (from Exchange Place in Jersey City, NJ to the Hudson Terminal Manin *hattan* (at bottom) the first was commuter subway tunnel serving NYC.






<u>Above</u>: an H&MRR stock certificate depicting the downtown tubes running from Pennsy's *Exchange Place* terminal in *Jersey City* (on the left) to the new *Hudson Terminal* in *Manhattan* (on the right).

Left: double-decked "Flying Junction" - just leaving the river tunnel and entering under Jersey City, a tube train from the east (Manhattan) is about to start heading southward towards the second complicated flying junction (between *Erie / Exchange Place / Grove Street*). 226







<u>Above</u>: detail-view of an H&M stock certificate highlights the *tubular construction* from which "The Tubes" got their name <u>Left</u>: *Hudson Terminal* (lower Manhattan) towers over its neighbors while the twin tubes pass safely below the busy *Hudson River* ship traffic above HUDSON TERMINAL BUILDING showing Underground Section, New York Cate



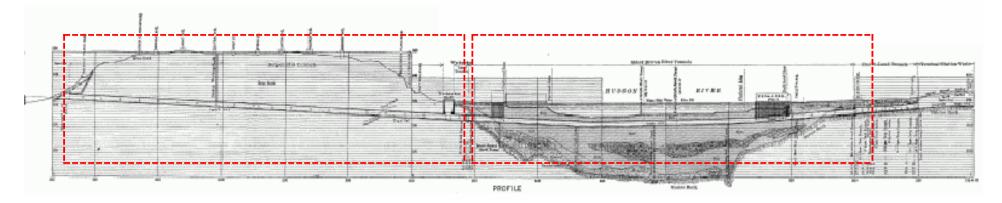
<u>Above</u>: the *subaqueous* tunnels (left) used tubular iron construction while the *subterranean* tunnels (right) used "cut & cover" and a concrete arch <u>Left</u>: although *Hudson Terminal* extended as far down as the later *World Trade Center* would (it was built atop the demolished HT buildings), it had fewer (three) underground levels;

- Arcade Level
- Concourse Level
- Track Level

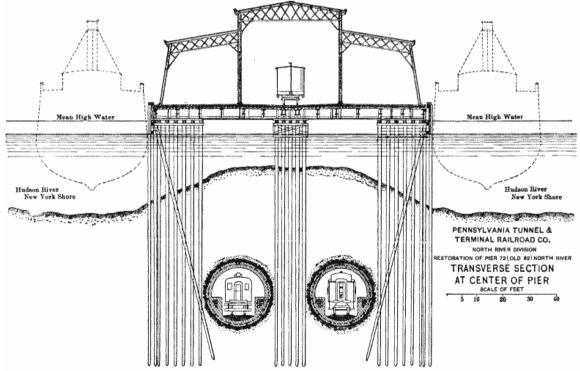




<u>Above</u>: postcard depicting the *Pennsylvania RR's* tunnels leading to/from *Pennsylvania Station* in NYC <u>Left</u>: the *Erie Railroad* tunneled through *Bergen Hill* to its terminal on the *Hudson River* where the tube station was built. While the *Pennsylvania RR's* cut was basically open and shallow and the *Lackawanna RR's* cut covered and deep, the Erie cut was a mixture of both.



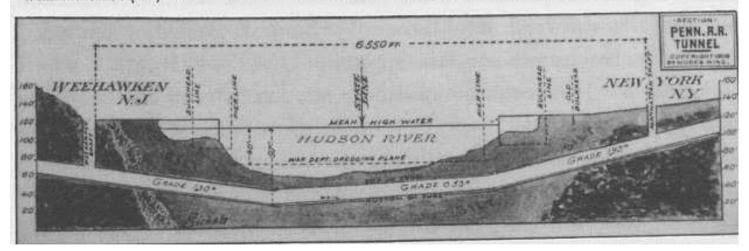
<u>Above</u>: profile section through the *Bergen Hill* (left) and Pennsy's *Hudson River Tunnel* (right)

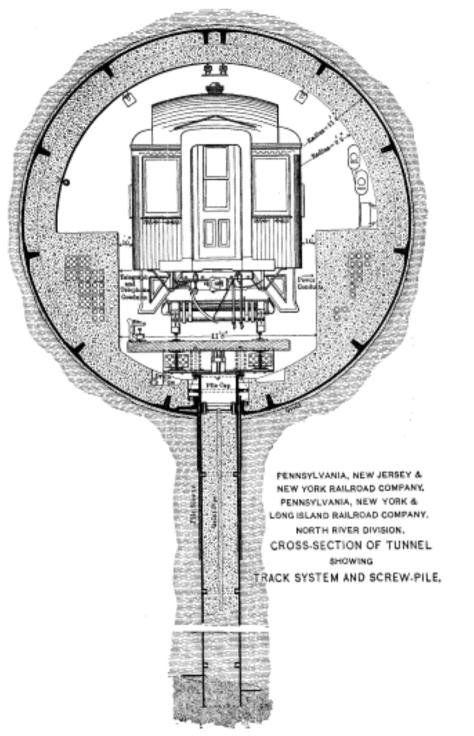


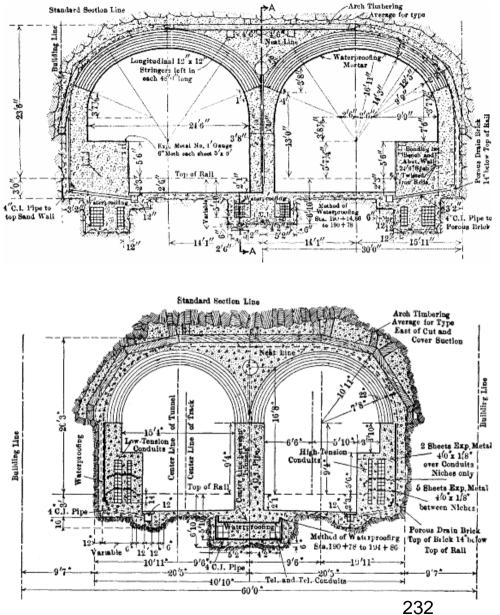
Above: "Transverse Section at Center of Pier"

NEN DERSEY	and the second second	6.550	SE L	T. N.H.IV YARE	
St I - men	HUDSON	RNER	CHINESE 21	34 may 1	15
Et Langenan man		FERR	1 server 4	14080	- transport
A SERIE	1 nours	Take	i carrier t	Titte 1	
R.R.			perce au S L		10
PLAN UP			CHER.M.		
NN.R.H.TUNNEL			SHALLSK L	Zepter	
NOSES RIVE BOR			THEFT A	direction 1	and the second s

PENNSYLVANIA TUNNEL PLAN; contract let May 2, '04, to O'Rourke Eng. Con. Co.; work begun in Manhattan shaft April 1, '04, in Weehawken shaft Sept. 1; shields of north tube met 168 ft. west of state line Sept. 12, '06, south tube, 370 ft. east of state line, Oct. 9, '06.







#### **Guessing Right a Little Profit**




"...The Pennsylvania Railroad on the other hand did not own a foot of land where its terminal rests, and although it purchased real estate in secret, 28 acres of it, it had to pay the land speculators who guessed right a little profit. So in 1902 the management wrote off \$5,000,000, which it considered exorbitant or excess price paid, from the cost of the land purchased..."


*The Wall Street Journal,* December 1912


RE: on its twenty-eight acres, sixteen miles of rails converged into twentyone tracks serving eleven platforms in *Pennsylvania Station*, *New York City* 

Left: ad for the opening of *"The New Pennsylvania Station"* (November 27<sup>th</sup> 1910)









<u>Above</u>: principals of the architectural firm of *McKim, Mead and White* – designers of *Penn Station*. From left to right: *Charles Follen McKim, William Rutherford Mead* and *Stanford White*.

#### The Pennsy's Big Work



"...Today the Pennsylvania Company, quite Railroad the largest of the country's transportation corporations, carries its plant and equipment at a book value of \$403,000,000. Including \$246,700,000 securities of affiliated corporations owned, \$61,700,000 marketable securities and other minor investments. Pennsylvania's property account totals \$727,700,000...by the time \$825,000,000 has been invested in New York tractions Pennsylvania's property and security account will be considerably larger than it is today, Pennsylvania's big work, however, is now for the most part behind it..." The Wall Street Journal, December 1912 240 Left: Penn Station's concourse








#### Location, Location, Location

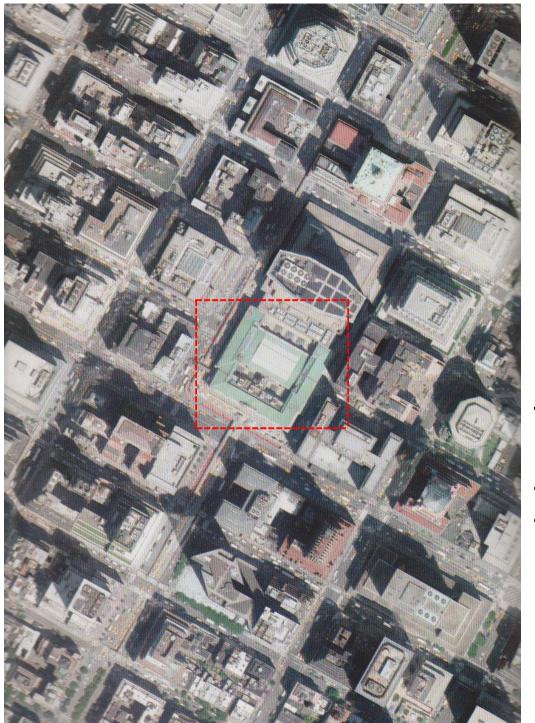
"When the first Grand Central Station was built it was away uptown; almost, it might be said, in the open country. But being the only station in New York City, it became the center of an active development. The great hotels, amusement places and the retail stores saw an advantage in being within easy reach of it; the famous residence and club district sprang up around it; many of the most beautiful buildings in the city were erected within short distance of it, and thus it is today Grand Central is in the very heart of the district that the visitor to New York wishes most to see, and not, as railroad stations often are, in an obscure or unattractive part of the city."

Banker's Magazine, January 1913



## "In the distance looms the northern end of the vast iron-and-glass train shed of Grand Central Depot"

<u>Above</u>: caption of photograph (ca. 1880s) showing two cows grazing in a pasture at nearby *Lexington Avenue* and *45th Street* (depot's *Train Shed* beyond) <sup>246</sup>



#### "While Grand Central was intricately woven into the city around it, Penn Station stood apart"

James Sanders, Urban Historian <u>Left</u>: aerial view of the *Midtown Business District* with *Grand Central* Terminal at the heart of the "42nd Street Corridor" and the "Grand Central District"

## Wilgus



In 1893, William John Wilgus (1865-1949) began working for the New York Central & Hudson River Railroad as an assistant engineer on its Rome, Watertown and **Ogdensburg** line. A native of Buffalo, NY, Wilgus never formally attended a college of engineering. Rather, he apprenticed for two years under a civil engineer (he also took a correspondence course drafting). With in his visionary, creative mind Wilgus understood intuitively that the two main problems facing Grand Central were, insufficient capacity and steam locomotives. 249

Wilgus quickly rose through the New York Central's ranks and by 1899, he was the railroad's Chief Engineer for Construction and Maintenance of tracks (he supervised the renovation of the depot). Effective 1908 (in the wake of the tunnel disaster of January 1902), the New York State Legislature revised the steam-powered locomotive ban to extend from 42<sup>nd</sup> Street to the Harlem River (non-compliance) would impose a \$500 per day fine). The Central seriously considered terminating service on the Bronx side of the Harlem River (linking with the NYC Subway). But William *Wigus* had a better idea.



# **Taking Wealth from the Air**

#### **Flash of Genius**

## "Suddenly, there came a flash of light. It was the most daring idea that ever occurred to me"

#### Wiilim J. Wigus

**RE:** after the January 1902 crash in the *Park Avenue Tunnel*, Wilgus sent a letter later that year (on December 22<sup>nd</sup> 1902) to W.H. Newman, President of the New York Central RR outlining his ideas for utilizing underground electric trains and for a new terminal building. By January 10<sup>th</sup> 1903, the Central's Board of Directors; which included J. P. Morgan, William Rockefeller and the Commodore's grandsons: Cornelius Vanderbilt II and William K. Vanderbilt, accepted Wilgus' plan and appointed him Vice President in Charge of Construction. Not only would electric trains eliminate the smoke in the tunnel/s problem, they were easier to maintain and did not require fuel on-board for power thus saving space and weight. Also, electric trains could accelerate more rapidly; ideal for commuter trains making frequent stops and starts. Subterranean tracks would be entirely feasible and open-ended train sheds would no longer be required. Most significant, a two level terminal (upper for long-distance, lower for suburban commuter trains) could/would replace the entire rail yard which extended to 56<sup>th</sup> Street (where they converged into the four right-of-way tracks) and could be covered over and the "air rights" above (for fourteen blocks north) sold to real estate developers whose buildings would straddle the tracks below, thus paying back (with profit) the enormous cost (estimated to be \$35 million). 253

"Dear Sir: I take pleasure in sending to you herewith a portfolio of suggested preliminary plans for a proposed Grand Central Terminal to be constructed in conjunction with the depression of our yard...These suggested plans, in addition to offering attractive hotel, office, restaurant, store and railroad space...will probably make it the most attractive locality in New York City and gain for us the approval of the general public and the municipal authorities."

William J. Wigus

RE: excerpt from correspondence to NYCRR president *W.H. Newman,* March 19<sup>th</sup> 1903

"...For decades it had owned the land where the tracks thrust their way down to the very heart of the island and there spread out to form the huge, gapping, dirty, unsightly train yards...the builders of the new terminal developed the idea of roofing over the tracks and the trains and building above them...This possibility, this idea, was fraught with tremendous importance to the City of New York. Its development meant reclamation work in the busiest and most compressed part of the continent... It meant the restoration to the city of streets that for years had been given over to the purposes of the railroad..."

The New York Times, February 2<sup>nd</sup> 1913

#### The Practicality of the Scheme

"At first, he properly questioned the practicality of the scheme. He felt that the office space would be a place only 'for birds to roost'; that the proposed hotel on the vacant square bounded by Madison Avenue, 43<sup>rd</sup> and 44<sup>th</sup> Streets and Vanderbilt Avenue, would be as unpopular as railroad hotels in Europe; that hansom cab-men could not be driven to use Madison Avenue because of their addiction to the sights of Fifth Avenue; and that underground horse cab-stands would be repulsive because of odors. My counter-arguments were that the rapidly increasing demand for office space in the vicinity would surely bring us tenants; that the use of electricity would obviate the features that made the European railroad hotels unpopular; that growing congestion would cause the cabman to gladly avail himself of the new thoroughfares; and that the coming of the motor-car, then in its infancy, instead of the horse-drawn vehicle would obviate objectionable odors. It was also necessary to urge counterarguments against the allegations of those who were not friendly to ramps in place of stairways and who opposed what they termed the 'grocery store' idea of lending the station to revenue producing purposes."

William J. Wigus

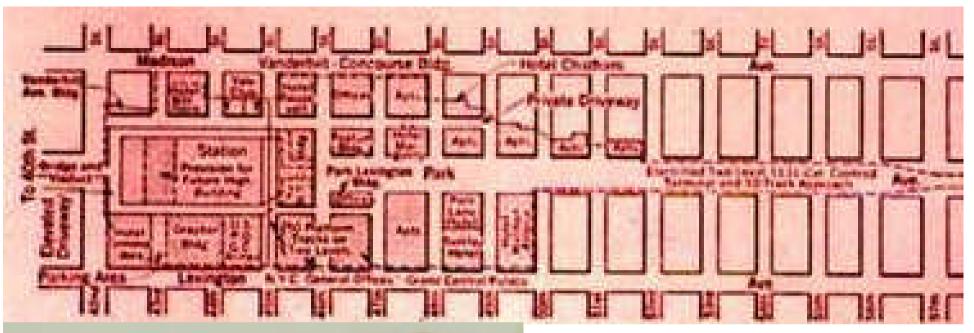
RE: recalling in later years *New York Central* president *W.H. Newman's* response to his letter outlining his ideas

## **The Beginning of Midtown**



"While house wreckers are tearing down the old Grand Central Station the New York Central's staff of engineers and draughtsmen are finishing the plans which will extend Park Avenue northward from the new station to Fifty-seventh Street over what is now a deep gully threaded with the tracks of the new terminal system."

*The New York Times*, June 26<sup>th</sup> 1910





<u>Above</u>: map (ca. 1917) of the development of *Park Avenue* above the underground train tunnels serving *Grand Central Terminal* marking the beginning of "Midtown" development <u>Left</u>: view looking south on *Park Avenue* from *54<sup>th</sup> Street* (ca. 1930s)

#### "...The entire scheme involves the use of some thirty city blocks. Part of this the railroad already owned. Part of it had to be specially bought, but the idea of using the air rights reduced by an immense sum the cost of the terminal. From a business standpoint, it was just as though the space to be excavated for the tracks of the terminal were in a part of the country where land cost little or nothing instead of in one of

the busiest and intense parts of Manhattan..."

The New York Times, February 2<sup>nd</sup> 1913



1300

E.45TH

1299

OST OFFICE

1204

1281

ST

RAND CENTRAL

GRAND CENTRA

1280

<u>Above</u>: subterranean double-level track lay-out (to the north of the new terminal) and the plan for *Park Avenue* and crossstreets

Left: track and block/lot plan (42<sup>nd</sup> to 52<sup>nd</sup> Street/s between Lexington and Madison Avenue/s

## **Terminal City**

# "...more than a gateway, more than a terminal. The terminal proper, the great head house, and its accompanying buildings, are simply the heart and the cause of a group of buildings that has been described as 'terminal city'..."

The New York Times

RE: when construction began in 1903 on the new terminal, the value of the land bounded by *Lexington* and *Madison Avenue/s*, from *41st* to *57th Street/s*, was valued at \$55 million. By 1914 – just one year after GCT opened, it was valued at \$117 million. By the mid-1920s, the value had more than doubled again. The NYCRR invested heavily in the properties having a \$121 million stake in twenty-one buildings by 1946.

#### **The Wonder in Their Midst**

"Right in the centre of New York stands a group of connected" buildings that are unique in the world's history. A man born in one of these buildings could live, carry on a large business and enjoy life's comforts and luxuries without ever emerging from beneath a roof...It consists of Grand Central Terminal and the buildings which can be reached from this massive central structure without setting foot outdoors. In this unit may be found every kind of food and clothing a human being needs, great banks, restaurants, stores of all descriptions and even picture galleries. It contains world-famous chefs, renowned orchestras, roof gardens and one of the largest ballrooms in the world. But all this has grown up so gradually before the eyes of New York's citizens that they have not realized the wonder that is in their midst." The New York Times, August 29th 1926



"...The two levels of tracks reaching from the outskirts of the city to Forty-second Street have been depressed below the surface of the streets, great girders have been swung across to support the restored thoroughfares, and over all the buildings of the terminal city are rising one by one, a real estate development of monumental proportions..." The New York Times, February 2<sup>nd</sup> 1913 "The term 'Grand Central' no longer designates a mere railroad station, but a large and impressive civic center...where there were formerly smoking tracks and fourstory buildings, there are large handsome structures – office buildings, stores, hotels, apartments and clubs...In fact, the whole surrounding neighborhood now goes by the name of the Grand Central District, and is one of the chief business centers of the metropolis."

Engineering News-Record, September 9<sup>th</sup> 1920

#### **One Stately Architectural Plan**



"... Of the thirty blocks, some fourteen are already built on or definitely allotted. The remaining sixteen are yet to be allotted. The terminal itself, with the offices over the baggage quarters. the extra office building, the Grand Central Palace, with its auditorium, the power and heating plant, the Adams Express Building and the Post Office are completed. The Biltmore Hotel and the incoming station, another hotel, and a Y.M.C.A. are definitely decided upon. It is highly probable that the new home of the Yale Club and the Racquet Club will be placed within the terminal group..."

The New York Times, Feb. 2<sup>nd</sup> 1913 <u>Left</u>: caption: "Birds-eye view of the new Grand Central Station as it will look when completed"

New York Tribune, June 26th 1910 270



<u>Above</u>: caption: "The 'Terminal City,' showing work when completed" (drawn by Vernon Howe Bailey) 271

#### **Dreams that the Architects Dreamed**

"....There are other building enterprises that have been spoken of, but which today are little more than dreams, dreams that the architects dreamed when they found themselves facing an opportunity so unusual in the history of city building. They found themselves working with big spaces in the heart of the metropolis. They realized that only within the area of the terminal city could a space of 400 feet by 400 feet of commercial ground easily be put to the use of some big artistic enterprise. Only in the jealously guarded parks of Manhattan could the National Academy of Design find another spot so suited to its purpose or the Directors of the Metropolitan Opera House find space at once so ample and so accessible for a new home. The possibility was immediately presented then, of having Park Avenue open into a great plaza with stately new opera house set in the centre, rivaling the beauty of the Plaza de l'Opera in Paris. The idea of placing the Metropolitan in the terminal group is an architect's dream. At present it is nothing more. So there has been talk of placing the National Academy there and other similar buildings, but they are dreams only. The future may see them there, and it may not..."

The New York Times, February 2<sup>nd</sup> 1913



"...Park Avenue, restored from Forty-fifth Street north as a great double thoroughfare, is another, and, for the buildings themselves, that in cornice lines and general style they will be made to conform to the one stately architectural plan. Harmony, then, is another element in the promised beauty of the terminal city..."

The New York Times, February 2<sup>nd</sup> 1913

#### **To Fashion Anew**

"....The old Grand Central was considered the marvel of its day, but when it became outgrown and the Directors of the New York Central and the New York, New Haven and Hartford began to consider the ways and means for building its successor they undertook a task larger than the mere replacing of the old station by a newer and larger one. They undertook to fashion anew that entire section of the city where the old station stood, to build or cause to be built thirty blocks of buildings in Manhattan, all guided by one hand that would supervise their purposes and direct the general harmony of architecture..."

The New York Times, February 2<sup>nd</sup> 1913






<u>Above Left</u>: covering the tracks below *Park Avenue* (looking south, towards the new terminal) (ca. 1910) <u>Above Right</u>: Park Avenue (looking north) from the new terminal (ca. 1920s) <u>Left</u>: *Lexington Avenue* and *46<sup>th</sup> Street* (ca. 1909) 277

#### **Cinderella Story**

"The story of Park Avenue is the old story of Cinderella. Yesterday a kitchen drudge of a street, today a resplendent princess; and the Fairy Godmother who waved the wand and wrought the change was electrification." Bartlet Maurice, Author

## **The Most Striking Thing**

"...It is one of the most striking things about the terminal city that it will be an array of buildings without any real basements – without any basements that are really at the base of the buildings. In the buildings already completed, the Grand Central Palace, for instance, or the huge office building that accommodates the executive business of the road and the terminal, the 'basements' are on the fourth floor. They call these quarters 'basements' because they are dedicated to purposes usually fulfilled by basements. They have storage rooms, and they accommodate the big pipes from which radiate the myriad pipes to heat the rooms..." The New York Times, February 2<sup>nd</sup> 1913






<u>Above</u>: Grand Central Terminal (foreground) with the New York Central Building/Tower at the north end (ca. 1930) <u>Left</u>: 1930s-era postcard featuring GCT and the NY Central building 282

#### **The Keystone**


"...designed by Warren & Wetmore and completed in 1929, a perfect punctuation mark in the midst of Park Avenue's sobriety. The New York Central Building rose higher than the others, as befitted not only the railroad's headquarters but the building in the center of the avenue; it culminated in a great pyramidal roof topped by an elaborate cupola. At the tower's base were set two great arches, vehicular tunnels which completed the impressive system of access and bypass roadways to bring traffic around the terminal. The building provided the perfect focus for the southward view from upper Park Avenue; it pulled the eye down that long line of apartment houses, gave it a moment of joy as it reached the exuberant top, then sent it on its way again, moving down the avenue..."

Paul Goldberger, Architectural Critic






<u>Above T&B</u>: caption: *"Looking south from 46th Street to 45th Street. Shows Grand Central during New York Central Building construction.* Dec. 9, 1927." Note the arches at the base for vehicular access through the building <u>Left</u>: the *New York Central Building* under construction, May 1928 <sup>285</sup>



"Traffic will pass directly through a skyscraper in a unique project now under construction in the very heart of New York City. One of the principal highways of the city, leading to a great railroad terminal, the Grand Central Station, is to pierce the thirty-two-story structure with twin tunnels. When the work is finished, you will be able to drive into the building at street level, climb through it on an inclined roadway, and emerge at the other side on an outdoor elevated roadway, that circles the station itself at a height of one story above the street." 286




Above Left: cut-away view of proposed ramp and roadway through the base of the New York Central Building carrying Park Avenue north (1928) Above Right: construction of ramp, January 1928 Left: looking north up Park Avenue from the New York Central Building (1929)<sup>287</sup>

i and we append the Ownhead Roadways around Grand Central Terminal Built 1927-1928 City of Hew York James I Walker Mayor New York Central Railroad Patrick & Growley, Prosident In Memonam, Amos Schaeffer Ire Allace George A Harwood



"Sunset comes to Park Avenue about two o'clock these days" The New Yorker, 1929 **RE: the New York Central Building**, located in the middle of Park Avenue, behind Grand Central *Terminal* (44th to 45th Street/s) was one of the last buildings erected in Terminal City (a.k.a. the "Grand Central District") that were built between 1910 and 1931. This building was designed by GCT's lead architectural firm Warren & Wetmore (built 1927-1929) to serve as the new offices of the New York Central Railroad. Until the construction of the Pan Δm **Building** behind GCT in the early 1960s, it reigned supreme on Park Avenue.





"The New York Central was by far Warren & Wetmore's most successful skyscraper design. If Grand Central Terminal was the secular basilica of the new midtown business district, the New York Central was its campanile, a proud representation of the power of the New York Central Railroad, personifying that corporation not so much as a force in transportation as in real estate, which together with stocks and bonds comprised the holy trinity of capitalism of the 1920s"

*Robert A.M. Stern,* Architect <sup>291</sup>

### **A Sense of Imperial Grandeur**



GATEWAY TO A

CON



"Gold is a conspicuous note in the decoration inside...Mr. Whitney Warren, the architect, believed a great railway building should have warmth and richness. The lobby gleams with cornices and friezes of gold, and several varieties of colored marble...Mr. Warren is particularly proud of the elevators...There are forty of them – with red walls and a blue cloudy ceiling and a great deal of bright gold trimming."

New Yorker magazine, February 9<sup>th</sup> 1929 <u>Above</u>: the ornate lobby of 230 Park Avenue (a.k.a. the New York Central Building) <u>Left</u>: poster for the New York Central Building



"The design and ornamentation celebrate the prowess of the New York Central Railroad, which had its headquarters on the premises. A sense of imperial grandeur is created by marble walls and bronze detail, which includes extensive use of the railroad's initials. The Chinese red elevator doors open into cabs with red walls, wood moldings, gilt domes, and painted cloudscapes."


RE: excerpt from: *Guide to New York City Landmarks.* Elevator indicator in the *New York Central Building's* lobby (top) and the prominent NYCRR logo (bottom).



"On the left is Transportation, symbolized by a male figure who bears a general resemblance to our old friend Mercury. His mate, a graceful woman, carries the attribute of industry, the distaff, while her arm, with a certain recklessness, embraces a beehive. The design is instinct with the elegance of style for which McCarten is famous: a style derived from the French, and consequently admirably suited to the spirit of the detail with which Warren & Wetmore have enriched these high portals." New Yorker magazine, Decemeber 15<sup>th</sup> 1928

RE: the clock and figures over the 46<sup>th</sup> Street entrance to the New York Central Building (above). It was designed by Edward McCarten who was clearly influenced by the monumental sculpture for GCT's facade. 295





Left: nighttime photograph of the area surrounding GCT (ca. 1940). The New York Central Building is visible behind the terminal building. This view of GCT lasted until the early 1960's, when the Pan Am Building (1963) was constructed, blocking the view of the New York Central Building (now the Helmsley Building, above).

#### Far More than a Dream

"....But the Biltmore Hotel is far more than a dream. It is a definitely planned hotel that will tower twenty-three stories into the air, just to the west of the terminal. In some ways the Biltmore will be just a little different from any other in the long list of New York hostelries. It will owe its distinction to being part and parcel of the terminal itself, for the Biltmore is to rise above the incoming station. It will open into that yet unbuilt part of the Grand Central. The passenger arriving at the terminal from somewhere beyond the limits of New York will be able to walk directly to the elevators that will lift him to the lobby of the Biltmore. He will be able to go directly from his seat in the Pullman to his room in the hotel, not only without once having passed beyond what will really be one structure..."


The New York Times, February 2<sup>nd</sup> 1913




The Biltmore Hotel (left), situated to the west of the new Grand Central Terminal; between Vanderbilt and Madison Avenue/s, East 43rd to East 44th Street/s, by architects Warren & Wetmore (1913). Twenty-six stories tall, it was set-back from Vanderbilt Avenue so as not to crowd the terminal. Meeting *"under the clock"* at the Biltmore" (above) became a 299 NYC tradition.

Builders: Geo, A. Fuller Co. Architectural Steel Protected by Solvay Hydraulie Paint. Terra-Cotta: Federal Terra Cotta Co. Front Brick: Fiske & Co., Inc. Electric Work: J. Livingston & Co., Inc. Oreamental Plaster: McNulty Bros., Inc. Warren & Wetmore } Associate Reed & Stem } Architects. Balcom & Darrow, Structural Engineers.

# HOTEL BILTMORE





RIGHT AT GRAND CENTRAL TERMINAL

#### NEW YORK'S MOST CONVENIENT FINE HOTEL

Your train brings you to within a few steps of your room in The Biltmare . . . No Taxi . . . No last time in traffic . . . then you're living in the very heart of New York . . . umart shops, theatres, affices, all within a few minutes' walk. That is why The Biltmore is New York's most convenient <u>fine</u> hatel . . . also the most moderate.

> Single rooms from \$4 Suites from \$12 (Parlar, Bedroom and Bath)

Madison Avenue at 43rd Street, New York


BOWMAN BILTMORE HOTELS CORPORATION David B. Mulligan, President <u>Above</u>: caption: *"The Grand Central Terminal Group of Buildings – A Monumental Gateway to a Great City" (Hotel Biltmore* at left) <u>Left</u>: advertisement for the Hotel Biltmore (ca. 1920s)


# Graybar



"The forty-foot concourse connecting the new thirty-two story Graybar Building with the Grand Central Terminal, will be vaulted by a ceiling on which modern industry will be portrayed...Edward Trumbull, artist, is rapidly bringing this painting to completion...he has to lie on his back on a platform, as Michelangelo did...On the west side of the vault will be a train drawn by a giant electric locomotive passing beneath а bridge...On the east side control of the air will be symbolized in portrayals of airplanes and radio instruments. A large airship will be shown gliding out of a cloud...The North side will represent the erection of steel work in large skyscraper. A Bessemer а converter will indicate the processes used in modern manufacture of steel." The New York Times, March 20<sup>th</sup> 1927

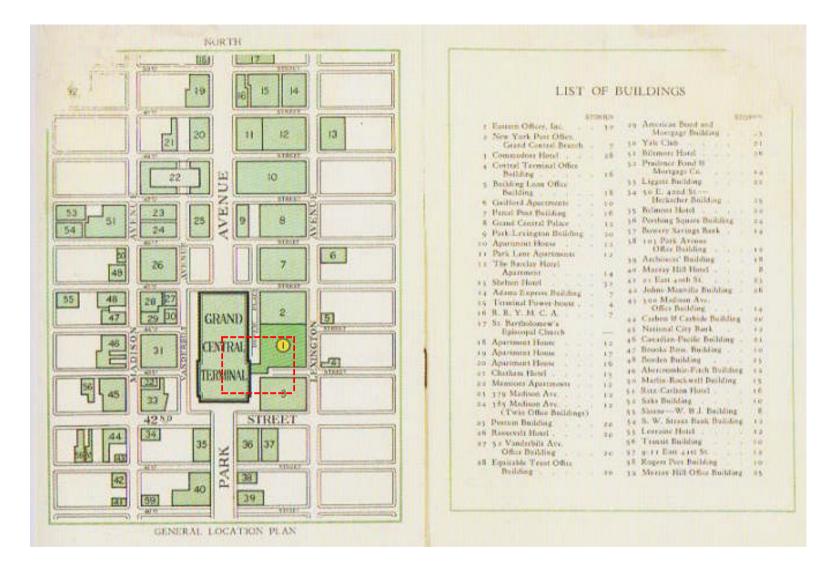
<u>Left</u>: the 32-story Graybar Building <sup>302</sup>






*Graybar Passage* (above left), the new 45<sup>th</sup> Street Passage (above right) and the Lexington Passage (left). The nexus that is GCT connects to twentyfour Grand Central Zone buildings via underground passageways such as these. 304





<u>Above</u>: a "General Location Plan" (left) and "List of Buildings" (right) from a promotional brochure (ca. 1927) for the "Eastern Offices Building" (No. 1). The name would later be changed to the *Graybar Building*. Note that the Graybar Passage's direct tunnel connection to GCT is indicated <sup>305</sup>





Left: the entry on Lexington Avenue to the Graybar Building. It was named "Graybar" in honor of Elisha <u>Gray</u> and Enos <u>Barton</u> – founders of Western Electric Company the (Graybar Electric Co. was а subsidiary of Western Electric). Like several other buildings in the Grand Central District, it has tunnel connections to GCT. The tendons used to support the entry canopies resemble a ship's hawsers (mooring ropes) and have figures of rats climbing them but are stymied by 306 the "baffles" in their way.

## **Great Trains Pass Under Me**

"He would have liked it better if the building had been anchored on solid rock. So now, as he felt the slight tremor in the walls once more, he paused, frowned and waited till it stopped. Then he smiled. 'Great trains pass under me,' he thought..."

RE: excerpt from You Can't Go Home Again by Thomas Wolfe

Homer G. Balcom, a prominent structural engineer for the twenty-story Park-Lexington Building (he's most remembered as the structural engineer for the *Empire State Building*) is credited with having devised a method of isolating support columns from the vibrations generated by trains via the track floor. In 1905, Balcom joined Reed & Stem. While overseeing the design of the new GCT and many interrelated structures, Balcom developed several innovative framing systems to span railroad lines, deal with track vibration and handle unstable foundation conditions. Included among his methods for insulating building frameworks from vibrations and stresses caused by track and street movements were effective uses of independent foundations, vibration-absorbing footing mats and vertical separations between buildings and traffic-carrying structures. A visible two-inch slot containing a vibration barrier separates many buildings on both *Park* and/or *Vanderbilt Avenue*/s from the sidewalk. The beams and girders that support the track levels and "roof" above (*Park Avenue*) are isolated from the columns that support the surrounding buildings of the Grand Central Zone to cutoff transmission of vibrations from the trains. Layers of lead, asbestos, sheet iron and other "baffling" materials were placed at the base of the 1,500 support columns for the track levels and streets above. As well, the columns were set deeper into the Manhattan bedrock to further dampen the vibrations. Even with these measures taken, the vibrations were not entirely eliminated. Just two protruding bolts in direct contact with a girder (supporting the tracks and street) caused noticeable vibrations throughout a luxury Park Avenue building. In general though, the vibration isolation seam around the buildings worked well in isolating the buildings from excessive vibrations.

"Everybody knows about the difficulty of building buildings over the Grand Central's tracks – how one apartment house vibrated distressingly for years until it was discovered that one little rivet in a pillar in the basement came in contact with metal connected with the tracks; and everybody knows how all the buildings in that region now are built with a two-inch space between the base of their walls and the sidewalks, because the sidewalks are supported by steel pillars springing from the track area and might transmit shivers all through the structures."

New Yorker magazine, February 9th 1929





<u>Above</u>: a very large, (432unit) apartment house at 277 Park Avenue (between 47th and 48th Street/s) was organized around a central court (above)

<u>Left</u>: *The Park Lane*, an apartment building/hotel that opened in the mid-1920s, featured a central dining room with a coffered ceiling

# **Pershing Square**



The area occupied by the *Park Avenue Viaduct* (outlined) became known as *Pershing Square*. Pershing Square hotels included, from left to right; the *Murray Hill Hotel*, the *Belmont Hotel*, the *Biltmore Hotel* and the *Commodore Hotel* (to the right of GCT). One more hotel was initially built around and connected to the new GCT: *The Roosevelt Hotel*, north of Pershing Square at *45 East 45th Street*. Designed by architect *George B. Post*, the Roosevelt opened on September 22<sup>nd</sup>

# **A Thoroughly Modern Hotel**


"...A hotel of another type, a thoroughly modern commercial hotel with rooms numbering possibly up to 2,000 and any of them to be had on moderate terms, is planned for another part of the terminal group. It is probable that this will be built directly to the east of the head house at Forty-second Street and Lexington Avenue, where the hospital stands now. The only reason why the plans are not more definite is because the subway plans have not been more definite. When it is finally established just where the line of the Lexington Avenue Subway is to be, then the work of building the big commercial hotel will be started..."

The New York Times, February 2<sup>nd</sup> 1913





Above: looking north from 41st Street and Park Avenue (ca. 1918). GCT (left), Commodore Hotel (right) and Pershing Square/Park Avenue Viaduct in foreground. The 2K-room Commodore Hotel was built in 1919 (by architects Warren & Wetmore). Now known as the Grand Hyatt New York, it provides links to GCT, the subway system, and the elevated Park Avenue Viaduct (left). The viaduct (built from 1917-1919) is located on Park Avenue South between 40th and 42nd Street/s. The raised roadway. which routes traffic around the terminal on an elevated terrace, returns to street level on 45th Street. NYC once planned to build a plaza named in honor of General John J. Pershing adjacent to the viaduct but the Pershing Square Building was built on that spot instead (in 1923). 316







**Caption (lower left): "Pershing** Square Building, Park Ave 41 to 42 Street, Made Feb 16, 1923, Charles T. Wills Inc., Builders N. Y. City. Irving Underhill. Pershing Square Building; Built: 1923; Architects: York & Sawyer. Built on the site of the Grand Union Hotel. The U-shaped 24story building contained a basement restaurant, street level shopping, and a second floor banking room."

#### **Enter The Donald**



In 1974, a relatively young and very ambitious Donald Trump bought the Commodore Hotel for \$10 million. He worked out a deal to transform it into one of the first Grand Hyatt hotels. Trump negotiated various tax breaks and in the process agreed to renovate the exterior of GCT. The exterior masonry of the Commodore was covered with a mirrorglass curtain-wall facade. As part of the the same deal, Trump optioned Penn Central's rail yards on the Hudson River, between 59th and 72nd Street/s that would eventually become Trump Place. The Grand Hyatt opened in 1980 and the neighborhood immediately began a transformation. Trump later sold his interest in the hotel for \$142 million. The **Commodore/Grand Hyatt deal established** "The Donald" as a major player in New York City's real estate heirarchy. 320





View/s of the west side of *Park Avenue South* looking north to Grand Central Terminal. At center is the *Belmont Hotel* (built: 1905, razed 1930 - Architect: *Warren & Wetmore*). The 22-story hotel was demolished in 1930 to clear the way for a skyscraper which was never built. In 1940, the *Airlines Building* was erected on the site. It was razed in 1977 to make way for the present *Phillip Morris Building*. <sup>321</sup>



<u>Above</u>: drawing of the Architect's Building, northeast corner of Park Avenue South and 40th Street (1913). GCT at left. The Architect's Building (built: 1912; razed 1979 - Architects: Ewing & Chappell and La Farge & Morris) was located at 101 Park Avenue. It housed the offices of the city's architectural elite including Kenneth Murchison, Arnold Brunner and the firm of McKim, Meade & White. The sixteen-story building was demolished to make way for a forty-nine story office tower.



### **The Overhead Street**






*"Park Avenue will be extended from its present high level at Fortieth street. It is to bridge Forty-second street and in a broad plaza swing around the great new station structure." Freight: The Shippers' Forum, August 1910* 





"...Many of those who have examined the Grand Central pictures as they have been drawn architecturally and published off and on during the last two years may wonder, when they journey over to that part of Forty-second street, as to the whereabouts of that overhead street and graceful bridge thrust from the very centre of the terminal's main facade to the higher level of Park Avenue at Fortieth Street, just over the arch of the Park Avenue tunnel. The street is not yet built, but it will be. Its building is up to the city, and the symmetry of the arrangement will not be interfered with by the unsightly projection of the Third Avenue 'L' which extends along Forty-second Street. Some way will be found to have that down..." The New York Times, February 2<sup>nd</sup> 1913

<u>Above</u>: rendering of GCT drawn for *Scientific American* by architectural illustrator *Jules Guerin* in 1912 (left). Note the "overhead street" wrapping around the terminal and "bridge" at center. At right, missing in this 1913 photograph is the *Park Avenue Viaduct Bridge*, (wrap-around "terraced" roadway still under construction).




Postcard view (ca. 1918) of southwest corner of GCT; *Vanderbilt Avenue* (left and *42<sup>nd</sup> Street* (right). The wrap-around terraced roadway complete but missing still is the *Park Avenue Viaduct Bridge* (it was completed in 1919). The Coomodore's statue would be added in 1929.





<u>Above</u>: *Grand Central Terminal* and "L" terminus looking east (right) and west (left) on 42nd Street, 1921 <u>Left</u>: GCT (left), *Commodore Hotel* (under construction, right) and the 42<sup>nd</sup> Street "L" terminus (highlighted), 1918





<u>Above</u>: Grand Central Terminal and 42<sup>nd</sup> Street "L" terminus (ca.1923). The "L" would be removed and GCT would be served by the new Lexington Avenue Subway line.

<u>Left</u>: corner of 42nd Street and *Vanderbilt Avenue* (ca. 1923)

329

"The demolition of the elevated railroad spur on Forty-second Street was celebrated yesterday by a parade and a luncheon at the Hotel Commodore...Speakers at the luncheon predicted that the work was the initial step in the removal of all elevated railway structures in the city..." The New York Times, May 23<sup>rd</sup> 1924

"...One of the unique features of the building, that means a great deal to the city of New York, because it opens up a north and south thoroughfare, is the overhead street. This approaches the building centrally at Forty-second Street, being carried over this as a viaduct. It then winds around either side of the Grand Central building as a broad terraced roadway raised above the main street level. It is by this street that Park Avenue passes around the station and continues north from Forty-fifth Street. The establishment of this new avenue will tend greatly to relieve the congestion on Fifth Avenue. From the overhead street there will be a cab entrance to the east-side of the station, enabling vehicles coming up Park Avenue from south of Forty-second Street to drive directly into the station, and after discharging their passengers leave the station on the Vanderbilt Avenue side..."


Scientific American Supplement, December 7<sup>th</sup> 1912



<u>Above</u>: overhead view of main facade (at right), terraced roadway below, *42nd Street* and the viaduct bridge (ca. 1941)

<u>Left</u>: view of *42nd Street* (looking west). GCT at right, with view of the terraced roadway along the main facade

# **Park Avenue Viaduct**



"Property owners, with city officials, will celebrate next Wednesday the opening of Park Avenue as a completed thoroughfare from Astor Place to the Harlem River...The steel viaduct extending from Fortieth to Forty-second Streets is in some respects the most noteworthy of the Park Avenue portion improvement...This roadway leads to high-level roadway on the west side of the Terminal Building that is 35 feet in width and is in reality an upper story of Vanderbilt Avenue. On the east side of the Terminal Building there is also a high-level roadway...but for the present the public is excluded because it Is legally a private right of way." The New York Times, April 13th 1919 Left: rendering by Vernon Howe Bailey that appeared in the NYT (11/26/1916) of the proposed Park Avenue Viaduct and Commodore Hotel



"Traffic will be carried over Forty-second Street at this level by a bridge, which will be an exact copy of the famous Alexander III Bridge over the river Seine in Paris. This structure, which was erected several years ago in honor of Alexander III of Russia, is said to be one of the most beautiful in the world." New York Times, March 4<sup>th</sup> 1910 335




The *Park Avenue Viaduct* (a.k.a. "Pershing Square Viaduct") runs from *40th Street* to GCT. The Viaduct was conceived in 1903 by the architectural firm of *Reed & Stem* as an expeditious way of moving traffic along *Park Avenue* and around the massive terminal. As designed by architects *Warren & Wetmore* in 1912 (constructed from 1917-1919), it consists of three low, broad arches (all originally open) composed of steel girders cantilevered from granite piers with an ornate iron railing running along the roadway above the arches. The Park Avenue Viaduct was designated a landmark by the *City of New York* in 1980.



<u>Left</u>: *Park Avenue Viaduct* under construction in foreground (ca. 1918). *Warren & Wetmore* originally conceived the viaduct to have tall pylons; like that of the *Alexander III Bridge* (1900), but they were not realized.

<u>Right</u>: each arch measures 200-feet in length for an overall length of 600-feet. The center arch (outlined) was enclosed at street level and presently houses a retail establishment (restaurant).








"...Once in place, this overhead street will be admirable for it is designed to do a large part in alleviating the street congestion and confusion at the doors of the terminal. The bridge will form the direct route for the approach to the station by carriages and automobiles. At its north end it gives on a gallery-like roadway that completely surrounds the head house and reaches each of the many carriage entrances, as well as the cab stands and baggage rooms just beyond. Besides lifting the vehicular burden from Forty-second Street this bridge furnishes the southern approach to that sumptuous boulevard which is being elaborated on the other side of the terminal and from there stretches due north as the main artery of the 'terminal city'..."

The New York Times, February 2<sup>nd</sup> 1913

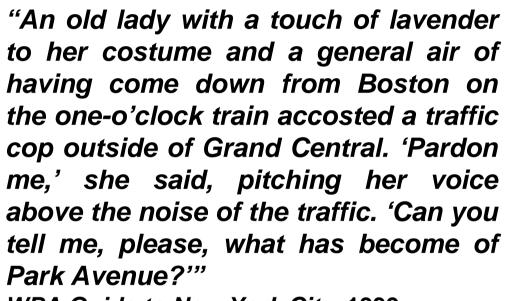




<u>Left</u>: an accident on the "terraced roadway" (corner of *E. 42<sup>nd</sup> Street* and *Vanderbilt Avenue*) leaves a car hanging precariously off the edge (1944)

<u>Above</u>: a steady stream of vehicles using both 42nd Street and the terraced roadway of GCT in this contemporary night-shot


# What Has Become of Park Avenue?



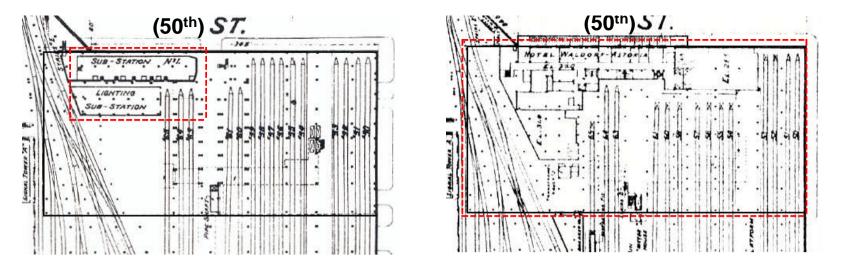
WPA Guide to New York City, 1939 Above: overhead view of 42nd Street, Park

Avenue Viaduct (center) and the elevated roadway (splitting around GCT)

Left: the south-bound elevated roadway along *Vanderbilt Avenue* (west-side of GCT) looking north 344



# **The Palace**

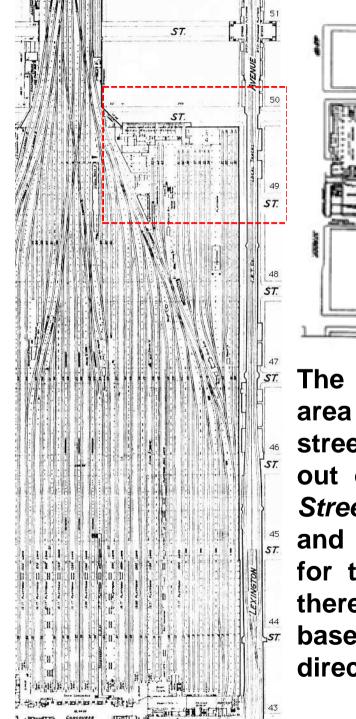


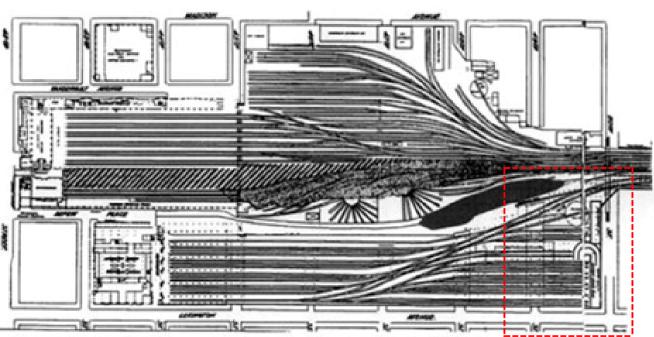
The Waldorf-Astoria Hotel (a.k.a. "New York City's Palace") was built from 1929 to 1931 on one of the Grand Central lots; a whole block from 49th to 50th Street/s between Park and Lexington Avenue/s (it replaced four buildings that were less than twenty years old). It was designed by the architectural firm of Schultze & Weaver. The NYCRR had an electrical substation along the 50th Street side of the block (outlined above-left, on 1912 track diagram, later track diagram - 1952, above-right). Along the 49th Street side were the railroad YMCA at Park Avenue, a large railroad *Powerhouse* in mid-block and a building for the *Adams Express Company* package service on *Lexington Avenue*. The Powerhouse supplied steam to the station and some of the other buildings, and the attached electrical building had transformers and storage batteries supplying traction power to the railroad. Both buildings became surplus in 1929 when the railroad 347 began getting steam and electric power from a utility company.



Left: from left-to-right: the YMCA, the Powerhouse and Adams Express Company, lined up along the north side of 49th Street (ca. 1914). Behind them, the electrical power building (along the length of 50th Street). These were substantial new buildings that were torn down to make way for the new Waldorf-Astoria Hotel. The block in the foreground is still not built upon thus the future "Waldorf Platform" is almost visible (the little building puffing steam (outlined) represents the end of the future Waldorf Platform, between tracks 63 and 61). To the left of that, station tracks converge on Park Avenue. To the right, an electric locomotive idles and further right, Adams Express' canopy (over their freight platform) is visible. <u>Right</u>: view looking northeast at the YMCA, Powerhouse and Adams Express Company with the outline of the proposed Waldorf-Astoria Hotel occupying the entire block.

"Work in preparing the block bounded by Park and Lexington Avenues, Forty-ninth and Fiftieth Streets, for the new Waldorf Hotel will begin tomorrow with the demolition of the New York Central's great electric and steam plants in that block which supply power, light, steam heat and hot water for the group of apartment houses, hotels and office buildings between Fiftieth Street and the Grand Central Terminal, as well as for railroad purposes. The plant, which contains the electrical converters through which passes the current providing power and light for trains and buildings, will be torn down and its mechanical facilities shifted a quarter mile south to the Grand Central Terminal." The New York Times, March 31<sup>st</sup> 1929





The heritage of the lot left an interesting backwater area of sidings below the Waldorf and nearby streets and lots which are still in use to hold trains out of the way. Gratings in the sidewalk of 49th Street and other streets allow glimpses of tracks and train roofs just below. The two wide platforms for the Powerhouse and Adams Express are still there. The Waldorf-Astoria was allowed a partial basement along the 50th Street side but is otherwise directly over the tracks and the two platforms. 350


# The Result of the Operation


"The facilities removed have been placed so deeply underground that they will never be a nuisance or interfere with the full development of the terminal. They operate in their new surroundings as efficiently and as reliably as in their former locations...The result of the operation is to remove from the Fiftieth Street block a collection of buildings out of harmony with the splendor of Grand Central Terminal and to permit the erection on their site of a monumental building of surpassing beauty."

New York Central Lines Magazine, March 1930



# Track 61





#### A Locomotive at the Waldorf

Theorem Territors have a being such take at the Wellard Association of the band's Weine Wellig a 1000 discoveres divide detection because of signifisions are design will make its defer to the relevant and bandware wellik.

This is the few of a new line of prompty boundaries shark sharely will go have service on the could atomitee many of the barry Ft Railand.

These experimentations offer the Association authorship a new advances on these key problems as they more force a second of signature, transversible recognitions — the probmession of proveding the linear transportation for that human public sect. This is the applicits of an exactly are lass of manpolehed distribution paragraph and heigh homomtion and orderane heigh your grant argumstrag from, parentes Learnable and the Grand Bireck Geopart. First Associate Learnable guilt and grant for the Tapp Abed explore which path and parent tentor whigh the area which path and parent tention whigh the area which path and parent tenferent Biocele source the new large character from George Biocele source the new large character of a set character community.


This is the '0,1000 inspection produced in sectors contexply function. Learning to the learning constraints has any other parallelities to the world. This is a proof day on the forum. Solving of the

TO BE EXHIBITED AT DEARBORN STREET STATION ANNER OCTOBER 157 AND 3ND

Wildow - special has the buildont of a new changingproved for the flame. Per Buildonial added have new technic legicital schereph to offer its processingers between Glocogani the Water.



"The new Waldorf-Astoria Hotel, to be erected in the block bounded by Park Avenue, Lexington Avenue, Forty-ninth and Fiftieth Streets, will have a private railway siding underneath the building, it was learned vesterday. Guests with private rail cars may have them routed directly to the hotel instead of to the Pennsylvania Station or the Grand Central Terminal, and may leave their cars at a special elevator which will take them directly to their suites or to the lobby. The arrangement is made possible because of the fact that the New York Central tracks pass directly beneath the block, which has been obtained by the Hotel Waldorf-Astoria Corporation from the New York Central Railroad on a sixty-three-year leasehold, the lease being in reality only for the 'air rights' on the site." The New York Times, September 8<sup>th</sup> 1929 **RE: excerpt from an article entitled:** New Waldorf Gets 355 **Own Rail Siding** 



<u>Above</u>: at left, a photograph taken on the abandoned platform. The man fifth from the left is *Adlai Stevenson*, a candidate for POTUS in 1952 (he gave a speech at the Waldorf on August 28<sup>th</sup> 1952). In the photo at right, he is emerging from the elevator. The "abandoned platform" is actually the former loading platform for the *Powerhouse*. The platform was never used/intended for regular passenger service and it was not even built for the hotel; it just happened to be in the right place. A stairway and a freight elevator run from the platform to a street entrance on *49th Street*. A comparison of plans before and after construction of the Waldorf shows that the freight elevator is not original. At some date after 1913, it was built in the location of a former pipe shaft and this was probably not possible until after the *Powerhouse* closed in 1929. Therefore, it was installed together with construction of the hotel. Although it is within the envelope of the hotel building, it opens only onto the street.

# **The Presidential Siding**

"Its location above the tracks permitted the celebrated hostelry the unique distinction of its own railroad side track in the basement, so to speak. Officially identified as Track 61 in one of Grand Central's storage areas, with a freight elevator providing access to the hotel, the siding was used on occasion for the arrival or departure of distinguished guests traveling by private railroad cars. General John J. Pershing was the first to use it, on a visit to the city in 1938. During the 1944 campaign Franklin D. Roosevelt gave a foreign policy address at the Waldorf and then descended into the 'basement' to the presidential rail car for the journey home to Hyde Park. On other occasions the siding has been used for such diverse affairs as a 1947 'debut at the Waldorf' for a new 6,000 horsepower diesel locomotive, or for a 1965 'underground party' for pop artist Andy Warhol." William D Middleton, Author

358



<u>Above</u>: armored railcar on Grand Central's abandoned *Track 61*. During his time in office, President *Franklin Roosevelt* utilized a secret rail line; Track 61, which provided an underground connection between *Grand Central Terminal* and the nearby *Waldorf-Astoria* hotel. There was a large freight elevator at the end of the track, big enough to fit the president's *Pierce Arrow* limousine, allowing FDR to enter and/or exit *New York City* discreetly. The "Presidential Siding" is a hidden reminder of the boiler house and substation that once stood on part of the site of the *Waldorf-Astoria Hotel*. The train yard's storage tracks below the Waldorf were used by train cars to collect and remove fly-ash (via chutes) from the plant's coal-powered boilers.

"Metro North spokesman Dan Brucker said that President Roosevelt's 'armor-plated Pierce Arrow car would drive off the train, onto this platform and into the elevator, and it would bring him and his car into the hotel garage.' The 6-footwide elevator, built to accommodate a 6,000-pound armored car, is kept in shape by elevator mechanic Darick Jones. Once at street level, Jones yanks the elevator gates open to reveal 49th Street. Driving an automobile with a slim profile, one could still make a sharp, right U-turn into the Waldorf garage...The locked entrance to the secret station is down a stairway concealed behind a brass door marked 101-121 49th St, below a sign that reads 'Metro-North Fire Exit.'"


Journal-News, September 9th 2001

RE: excerpt from an article entitled: "Discovering the Secrets of Grand Central Terminal"




Elevator door (center) at *101-121 East 49th Street* (2002). The matching bay/s to the left go to the hotel garage and the closed one (on the right) probably once did too (it has protective curbs). The elevator, by contrast, not only has no curbs but has a small, well worn step. <sup>361</sup>





<u>Top Left</u>: view north (from 45<sup>th</sup> Street) looking up Park Avenue (ca. 1930s) <u>Top Right</u>: view south (from 54<sup>th</sup> Street) looking down Park Avenue (ca. 1920s) <u>Left</u>: the Waldorf-Astoria hotel and Park Avenue, looking south (ca. 1932). Including the Waldorf, only three pre-WWII Park Avenue North buildings remain. The others are Saint Bartholemew's Church, the Racquet Club and the Postum <sup>362</sup>

## **Saint Bart's**



"...After completion of the New York Central's terminal work, which gave Park Avenue three new blocks from Forty-fifth to Fiftieth Street, the old brewery had stood as an obstacle...Today, the classic new edifice of St. Bartholomew's Church attests to the revolutionary change in the district." The New York Times, June 26<sup>th</sup> 1921

<u>Above</u>: at left, looking north up *Park Avenue* (around *E. 49th Street*). Saint Bartholemew's Episcopal Church is center-right in the photo (outlined). The photo was taken in 1922, prior to the widening of Park Avenue (1927). At right, looking across Park Avenue (to the SE corner of Park Avenue and *E. 50th Street*) at St. Bart's (the Waldorf-Astoria Hotel is in view to its right). The Byzantine-style church was designed by architect Bertram Goodhue and replaced the Schaefer Brewery formerly located on the site. The church was consecrated in 1918.

# **Glass Box Chic**



Lever House (1952) at Park Avenue and 54th Street by Skidmore, **Owings & Merrill (left)** and the Seagram Building at Park Avenue and 53<sup>rd</sup> Street (1958) by architect Mies van der Rohe (right). Two iconic structures of the post-WWII era on Park Avenue North. These and other International style "Glass Boxes" would replace nearly all the pre-WWII Grand Central Terminal Zone buildings on Park Avenue North, as far as E. 59<sup>th</sup> Street.

#### Thus from the Air Would be Taken Wealth

"Thus from the air would be taken wealth with which to finance obligatory vast changes otherwise nonproductive...could be transformed from a nonproductive agency of transportation to a self-contained producer of revenue – a gold mine so to speak"

William J. Wigus

RE: Wigus did not invent the concept of *air rights,* but he would exploit it on an unheard of scale to finance the electrification of the Central and to raze the old station and put in its place a state-of-the-art terminal. Despite the fact the NYCRR made most of its money hauling freight, not people, and the projected cost for the electrification/improvements represented approximately half the Central's annual income, the project was given the green light. No longer would passengers be transported downtown from Grand Central. Thus, the new edifice would be a *Termina*l rather than a *Station*.

## **Public Good, Private Gain**

"...marked the opening of a remarkable opportunity for the accomplishment of a public good with considerations of private gain in behalf of the corporation involved" William J. Wigus

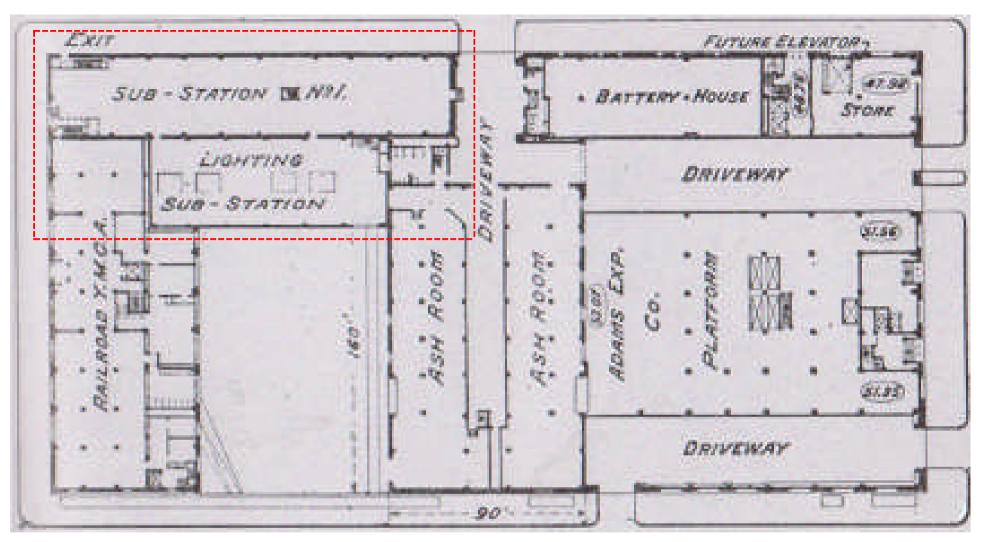


"Park Avenue development within the last six years constitutes one of the most striking chapters in the real estate history of New York. The transformation of this broad highway, resting on the tracks of the New York Central railroad, from a lane of old flats and tumble-down nondescript buildings of various types within the last decade, into a leading residential community ranking with Fifth Avenue, records one of the most remarkable architectural triumphs in the annals of the city..." The New York Times, June 26<sup>th</sup> 1921 <u>Above</u>: The Terminal Zone – from a promotional brochure for the New York *Central Building* (ca. 1928)


### **The Powerhouse**



"....For all the buildings of the Grand Central group will be heated from one power and heating plant, the one already erected at Fiftieth Street, between Park and Lexington Avenues. Having no basements of their own, the buildings of the group, both present and prospective, will have to depend on the machinery housed at Fiftieth Street. This already sends the hot water down to the head house, to the general office, the Post Office, and so on, and some of it travels more than a mile before it returns to the heating plant at Fiftieth Street. From the roof of that plant two huge smokestacks rise to a towering height. These smokestacks are interesting, for they are the only ones in the whole thirty blocks. And when the thirty blocks have all been *'improved' they will remain the solitary* smokestacks in that part of New York. Even they are equipped with the last word in smoke consumers, so that, even when it is a completed and thriving area, the terminal city will be smokeless. That is one element in the promised beauty..." The New York Times, February 2<sup>nd</sup> 1913




<u>Above</u>: plan of the boiler house and substation (ca. 1912). *E. 50th Street* is at top and *E. 49th Street* is at the bottom of the plan. The NYCRR generated its own electricity at two power plants, one in *Yonkers* (*Westchester*) and the other in *Port Morris* (*Bronx*). Combined, they generated 11K-volt, 25-cycle AC which fed the sub-station located just east of *Park Avenue*. The substation converted the AC feed into 660-volt DC to power the Central's electric locomotives.




"The service plant furnishes electricity for lighting, the operation of elevator and other motors, heat for all buildings within the terminal. And steam for heating of cars in the station. Fire and service pumps, freightelevator pumps, compressors and miscellaneous pumps and boiler-plant auxiliaries are also installed. The service station is primarily a heating plant. Steam required for heating cars within the terminal is drawn from the boilers through reducing valves...The heating of all the various buildings within the terminal area is by hot water, heated by the exhaust steam of the various units in the power plant...The water is heated in three large 'evenflow' exhauststeam heaters, and is circulated by suitable motor-driven centrifugal pumps...Coal is delivered either by cars on the track level, or by trucks on the street level." *Power* magazine, May 20<sup>th</sup> 1913 Left: view looking north of the NYCRR's boiler house and substation (ca. 1929) from Park Lane -375 a private street no longer in existence

"The extent of the power and heating plant facilities serving the terminal layout is indicated by the fact that on the coldest days the coal consumption reaches 500 tons, and the average boiler load per day during a cold month is about 5,000,000 lbs. of steam...Both steam and hot water heating systems are used and the hot water mains alone have a total length of over four miles...A complete refrigeration plant is also included in the power units...From the 50th Street plant hot water for heating purposes is driven a mile in its circuit to most of the buildings in the group including the main station building, the incoming station, the terminal offices, the Post Office, general office building, the Vanderbilt Concourse Offices, Grand Central Palace, the Yale Club, the Biltmore Hotel, the Express Building and the Y.M.C.A., the last being in the same block as the 50th Street power plant. Three stages of pressure are necessary to provide for the great height to which hot water is raised in connection with heating the Biltmore Hotel." 376 Engineering News-Record, September 9<sup>th</sup> 1920



<u>Right</u>: early postcard, caption: *"The Grand Central Terminal Showing Hotel Commodore, Yale Club and Biltmore Hotel. New York City."* The *Commodore Hotel* is to the right of GCT, fronting on *42<sup>nd</sup> Street* with *Depew Place* separating it from the terminal. The *Yale Club* and *Biltmore Hotel* are to the left of GCT, fronting on *Vanderbilt Avenue*, across from GCT.


"The water mains are divided into three groups, carrying different pressures to conform to the height of the building. A building seven stories high is connected to the low pressure system; buildings above this height up to seventeen stories use the intermediate pressure system for the section above the part taken by the low-pressure system, while stories beyond seventeen, up to and including twenty-seven stories, are supplied by the high-pressure system. This hot-water heating system, with its provision for extension, is the largest of its kind existing, and will be ample to supply a town having between 6,000 and 7,000 standard country homes...The water circulated through these systems is not wasted, but is reheated and pumped continuously throughout the system, all of the exhaust steam available from the steam turbines and auxiliaries at the service plant being used for heating, supplemented by live steam when the heating loads exceed the amount of exhaust steam available." 378 Railway Review, August 1915





<u>Top Left</u>: close-up of the boiler house and service plant - south side of *50th Street* looking east (ca. 1929)

<u>Top Right</u>: the two towers of the boiler house were equipped with "smoke consumers" thus, they were smokeless stacks (ca. 1926). <u>Left</u>: the 50th Street substation under construction (ca. 1906) <sub>379</sub>



"The construction of this building was done in a rush, as the old plant had been put out of service in the summer of 1910...two of the boilers in the new building were functioning on October 15, 1910, although there were no sides to the building at the time...Adjoining this building there is the rotary lighting substation, which is 109 feet long, 40 feet wide and 73 feet high above the track level, and the building contains the rotary converters, transformers, switchboards, and other apparatus to supply electricity throughout the terminal, for all purposes except traction. At present there are installed two rotary converters of 1,500 KW capacity. There is a balancer set of 130 KW capacity, and space for two additional converters."

Railway Review, August 1915

Above: substation 1,500 KW Rotary Converter at left, control panel at right

# **The Moving Job**

"Among the wholesale business secured by The New York Edison Company is the group of 30 large buildings in the Grand Central Terminal area, formerly supplied by The New York Central and Hudson River Railroad Company, with installations aggregating about 30,000 kilowatts, and an annual consumption exceeding 50,000,000 kilowatt hours."

Consolidated Gas Company of New York and its Affiliated Gas and Electric Companies, Annual Report, 1927

RE: Consolidated Gas Company of New York – forerunner of the Consolidated Edison Company (a.k.a. "Con Ed") was supplying the Central with electrical power in bulk on a contract basis for GCT and the buildings of *Terminal City* by 1927. The *50th Street* boiler house and substation continued operations until 1930 by which time the value of land in the vicinity of *Park Avenue North* made it and adjoining structures untenable thus the entire block would become the new home of the *Waldorf-Astoria Hotel* (the original Waldorf was located on the site now occupied by the *Empire State Building*). Without the boiler house, the Central would no longer be able to produce steam for its operations so it contracted with the *New York Steam Company* to supply its needs. However, the substation would be a different story altogether.




"The magnitude of this moving job becomes apparent when one considers that the engineers were compelled to dismantle the plant, move much of it the distance of seven blocks, and add new apparatus, without interfering with the operation of the terminal or of the trains entering it, without hampering street traffic, which is quite heavy, and finish the job on a scheduled date which necessitated the work being placed on an emergency basis."

#### Scientific American, June 1930

RE: In 1918, boilers had been installed deep under 43rd Street, near Lexington Avenue. These boilers were removed and the area (100feet below the Graybar Building) was enlarged (via excavation through solid rock) to accommodate the world's largest substation (at the time). Tracks below the old 50<sup>t</sup>th Street substation were used to move heavy machinery via freight cars to the new 43rd street location where it was lowered into place. Left: substation staircase in solid rock 383 "It was necessary to transfer, among other material, an 8,000 ampere electric storage battery consisting of 150 tanks weighing 5,000 pounds each. In every tank were lead plates submerged in sulphuric acid. As it is against the law to transport such open tanks of acid through the city streets, the New York Central made use of tunnels that run through the terminal."

Scientific American, June 1930

# 20/20 Foresight



"Years ago the engineers of the New York Central Lines foresaw the possibility that they would some day have to transfer the heating plant to Forty-third Street, and they kept free a large excavation in that section. Plans for this new structure were laid out even before the Graybar Building was constructed, and when the time came for demolishing the old power house at Fiftieth Street everything was in readiness...The new plant is cradled in the bedrock of the island. Great steel beams and pillars support the weight above. Thousands of feet of pipe and wire wind in and out. Heavy armatures, when they are being lowered by crane into the depths, vaguely resemble divers going to explore the sea bottom...The new substation will have a preliminary capacity of 25,000 kilowatts, with room for expansion up to 32,600." The New York Times, December 1<sup>st</sup> 1929 386


<u>Above</u>: 1,500 KW *Rotary Converter* (note the lifting ring welded at top)

The present site of the substation – an excavation about 90 feet deep and 225 feet long by 60 feet wide – had previously been made in the solid rock under 43<sup>rd</sup> Street, to accommodate a boiler plant. Two boilers were installed, with room for four more. This plant consisted of four floors: a basement, a boiler room, a meter room, and the coal bunkers. The stack extended to the top of the Commodore Hotel and was concealed in that structure. Another vast cellar was also dug out under the southern end of the Graybar Building...Calculations then established the fact that it would be possible to utilize the great stone vault, intended for the boiler plant, as the new site of the substation."


Scientific American, June 1930



"The new plant contains only the most up-to-date equipment. Five large General Electric rotary transformers will convert traction power for trains, totaling 17,000 kilowatts. Five other converters will provide 8,000 kilowatts of electric current for lighting and for elevators. One electric and two traction rotaries are already in operation and the others will be put in service as soon as installed. Three of these rotaries, each with a capacity of 4,000 kilowatts, are brand new and represent the latest in size and force. The others are being brought from the former plant at Fiftieth Street...Air for cooling the apparatus will be drawn down into the subterranean depths through the ash hoist once used in conjunction with the former boiler plant." The New York Times, December 1<sup>st</sup> 1929



## **The Burma Road**



"Light, heat, and power is distributed by this plant to more than 60,000 persons occupying floor space exceeding 256 acres. This plant provides the electricity which illuminates 100,000 or more electric lights, moves more than 650 trains daily, operates 325 elevators in 28 buildings, and supplies these buildings – among the largest in the world – with the hot water which heats some, the steam that heats others, and hot water for general purposes. It also distributes steam to warm innumerable railroad cars, and its compressed air, not only for railroad purposes, but to open and close hundreds of elevator doors to the buildings, to assist in cleaning, and for other uses."

Scientific American, June 1930


<u>Above</u>: passageway with large steam pipes and valves. Because of the oppressive heat and humidity, these passageways were known as "The Burma Road." <sup>392</sup>



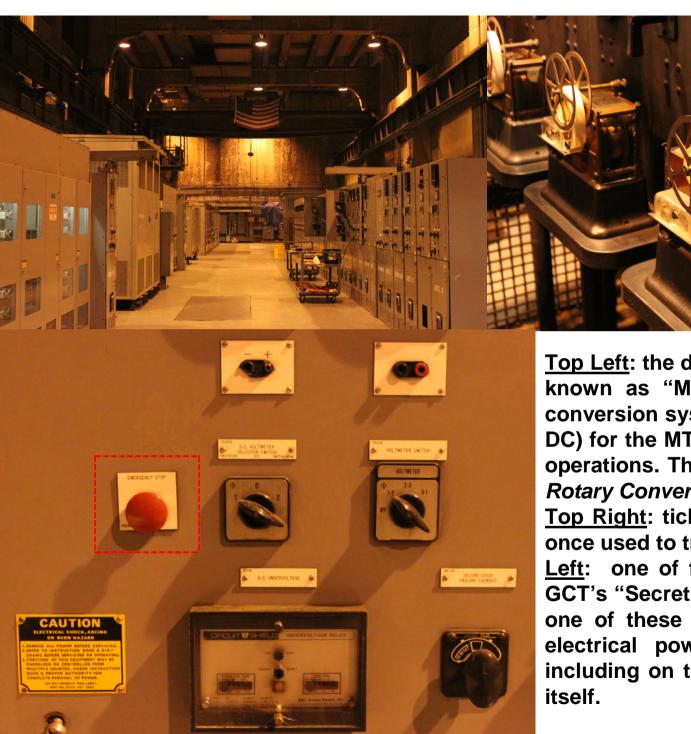
"It was necessary to design and install an entirely new set of switchboards for the lighting and traction substations and an extension of the switchboard of lighting substation 1-B; to provide a large system of air filters to cleanse the air entering the substations, battery room and air compressors. Part of the ventilation system involved the provision of an air intake ten feet by ten feet square cut through solid rock, so that half the air entering the substation should come from the suburban loop track area, where additional terminal ventilation was necessary."

*New York Central Lines Magazine,* March 1930 <u>Left</u>: DC lighting breaker board in substation. This board controlled lighting throughout the GCT complex.





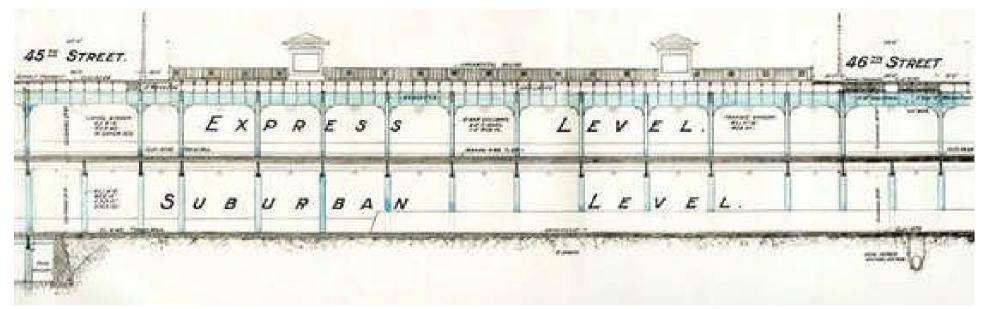
Left: Knife Switches for the original batteries and rotary converters. The converters were in service until July 1989 at which time they were replaced with solid-state rectifiers (top left & right).



<u>Top Left</u>: the deepest basement in NYC known as "M42." It has three power conversion systems (to change AC into DC) for the MTA's *Metro-North Railroad* operations. These replaced the original *Rotary Converters*.

<u>Top Right</u>: ticker tapes (ca. 1922) were once used to track train movements <u>Left</u>: one of four red "off" buttons in GCT's "Secret Basement". Pushing any one of these buttons will shut off all electrical power to *Metro-North RR*; including on trains and in the terminal <sup>396</sup>

### **Divide and Conquer**



"...Another innovation in the new terminal that will prove of great significance is the loop system of tracks. It was planned trains on the seventy-nine acres of tracks should approach, give forth their passengers, move on around the loop, halt to deposit their baggage, and then sweep on out of the terminal. The old incalculable loss of time from backing and shifting will be gone with this new system introduced, and just as the incoming and outgoing folk have been separated, and the express traffic divided from the local, so the old confusion of baggage and traveler will be abolished. It will all save time and eliminate friction, and it means a fortune to the New York Central to have time saved and friction eliminated in its new home..."

*The New York Times,* February 2<sup>nd</sup> 1913 <u>Above</u>: cross-section through GCT's bi-level train shed, which separated long distance (express) and commuter (suburban) trains



When GCT opened for business on February 2<sup>nd</sup> 1913, its underground train shed had a capacity for 123 active tracks. Sixty-seven served trains on both the upper and lower levels carrying passengers and mail;

- Tracks 1 thru 42 on the upper level (long-distance trains)
- Tracks 101 thru 125 on the lower level (commuter trains)

The balance of fifty-six tracks were used for cleaning, storage and maintenance. At both levels, tracks cutting diagonally across the train shed (known as "Ladder Tracks") allowed for easy access to other tracks and special "Loop Tracks" allowed for quick turnarounds. Though it has varied over the years, on average the upper level used twenty-seven tracks for boarding trains, twenty-eight (shorter) tracks for express and mail services while the balance were used for storage during long-distance train assembly. Seventeen tracks were used on the lower level for passenger boarding while thirty-six plus were used for train storage and several other tracks were used for maintenance. The design of the lower level allowed all tracks to be used for either passenger boarding or equipment storage. 399

"Few of the millions who annually go through Grand Central Terminal see all of it because the building was designed to keep 30,000 people at a time moving to and from trains. The trains themselves, during rush hours, glide in or out at the rate of one every minute on its 67 stub tracks, a two-layer network of steel occupying some 48 acres of the most valuable real estate in the world...Seldom does a visitor get a chance to explore the railroad yard beneath the 722-foot roof of the main station building and the cavern of rock, steel and concrete which leads the road northward underneath Park Avenue."

Popular Mechanics, November 1944

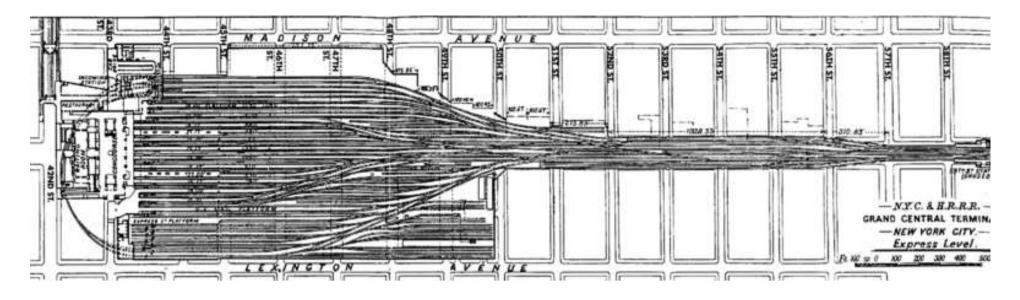




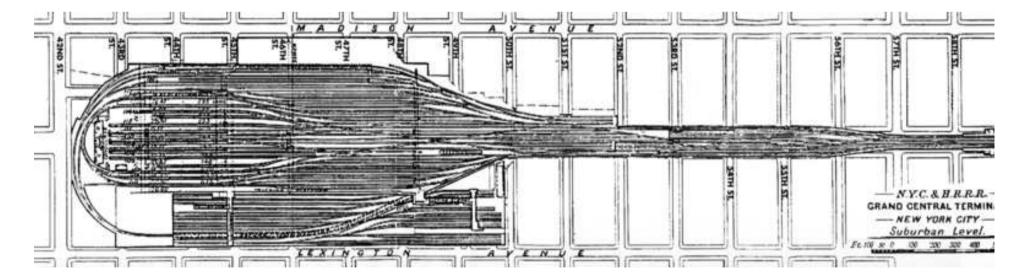
#### **Top Left: train shed tracks Top Right: loop tracks**

Left: ladder tracks in an "Interlocking" area of the train shed. The tracks are controlled by signals, switches and control equipment housed in a signal tower which is controlled by a tower operator.

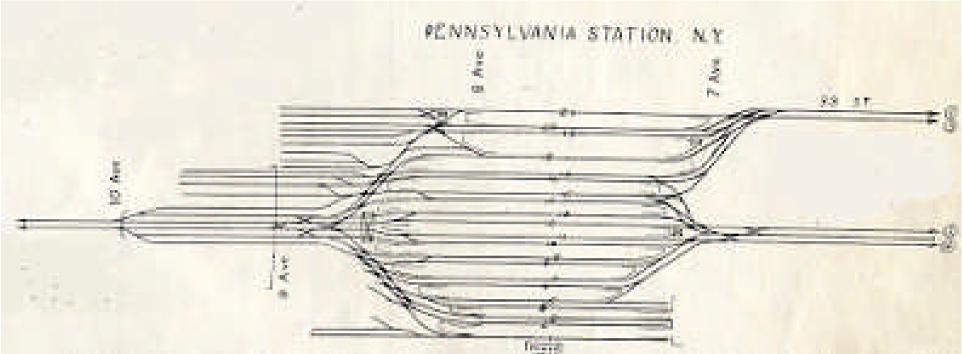
"The area occupied by the express level equals 46.4 acres, and the plans provide for 19.5 miles of track. There are 42 tracks on this level, of which 29 are adjacent to platforms, while the total length of these tracks along platforms on this level is 28,850 feet...Immediately east of the inbound tracks are located 22 stub and outbound tracks, while east of these there are 11 tracks for the loading of baggage, mail and express, and for storage, with three running tracks beyond connecting with the loop. Between the ladders leading to the outgoing tracks and loop tracks, there are two storage yards for equipment, while the third yard for similar purposes is located in the corner near Fiftieth street and Lexington avenue. A total storage capacity of 1,050 cars is secured on this and the lower level." *Railway Age Gazette,* November 22<sup>nd</sup> 1912



Above: Upper Level (long-distance/express) track layout (showing balloon loop)

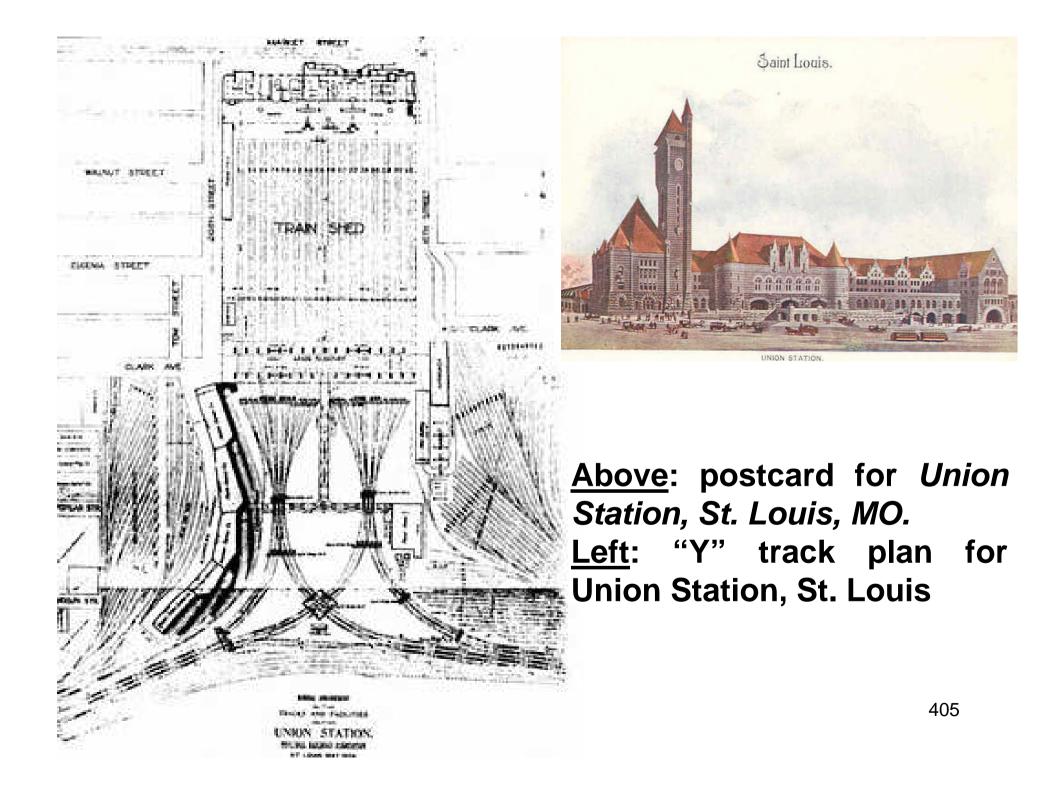



<u>Above</u>: Lower Level (suburban) track layout (showing balloon loop)  $_{403}$ 





"...The great objection to the terminal or sub-station is the stalling of the locomotive, whether it be steam or electric...the railroads are overcoming it by any one of several arrangements. Some of these are the loop system of tracks and the 'Y' system which is used very effectively in the Union Station in St. Louis, although some students of the subject consider this system rather dangerous. Another system is that used by the Pennsylvania Station in New York, which virtually gives the advantage of a through station..." The New York Times, February 2<sup>nd</sup> 1913 404 Above: Penn Station track plan and aerial view (left)






"...The great train capacity of the station will be due to this system. This is estimated at a maximum of two hundred trains an hour. Instead of trains coming in, discharging passengers, and backing out in the old cumbersome fashion, they will continue, when empty, around the loop under the southerly front of the station; and then will run over to one side of the station yard, where they will be cleaned and made ready for the next trip..."

The New York Times, February 2<sup>nd</sup> 1913


<u>Above</u>: diagramatic sectional view of GCT showing upper and lower level/s loops (ca. 1949). The lower level loop was not operational until 1927.



"...The necessity of some such system as the 'loop' is better appreciated when the magnitude of the train dispatcher's task at the new terminal is realized. It must be remembered that it has a total of sixty-eight tracks, of which forty-six have platforms, as against twenty-one tracks in the Pennsylvania Station, thirty-two in the South Station, Boston, or the St. Louis Union Station, and against eighteen in the Frankfurt-on-the Main Station, Germany..."

The New York Times, February 2<sup>nd</sup> 1913

<u>Above</u>: B&W (left) and color (right) rendering/s of a cross-sectional view of the many levels of the new *Grand Central Terminal* (ca. 1912) 407



"Express and suburban passengers will be kept separate. There will consequently be much less danger of a frustrated suburbanite running blindly through a seemingly familiar gate to find himself on an express, when it is too late to get off." <sup>408</sup>

## A Gigantic Rabbit Warren

"...the new terminal has been built to last for many years to come. How many years no one knows...No one assumes that the present terminal will serve forever, but, according to the Grand Central authorities it will be fit to permit the passing through its gateway of 100,000,000 persons every year. When the traffic exceeds that, who knows?..."

The New York Times, February 2<sup>nd</sup> 1913

RE: by 1926, 15K residents and 25K workers of the *Grand Central Zone* could reach their homes and/or offices via GCT without ever stepping outside. It was likened to "a gigantic rabbit warren."



# **The Great Terminus**

### **Every Nook and Corner**

"Grand Central Terminal is the center of the most extensive combination of passenger transportation lines in the world On Forty-second street there will be the completion of the Belmont Tunnel to Long Island, the Hudson & Manhattan Tunnels to New Jersey and the Lexington Avenue Subway, four great arteries of local transit, including the present Interborough Subway, having direct sub-surface connections with both the outgoing and incoming stations of Grand Central Terminal. In addition, electric surface lines, radiating in all directions, pass the door...There is thus established and intercommunication of travel between the New York Central Lines and the lines of local transit that places every nook and corner of Greater New York, Long Island and Jersey City in direct touch with this great railway terminal." Bankers' Magazine, January 1913



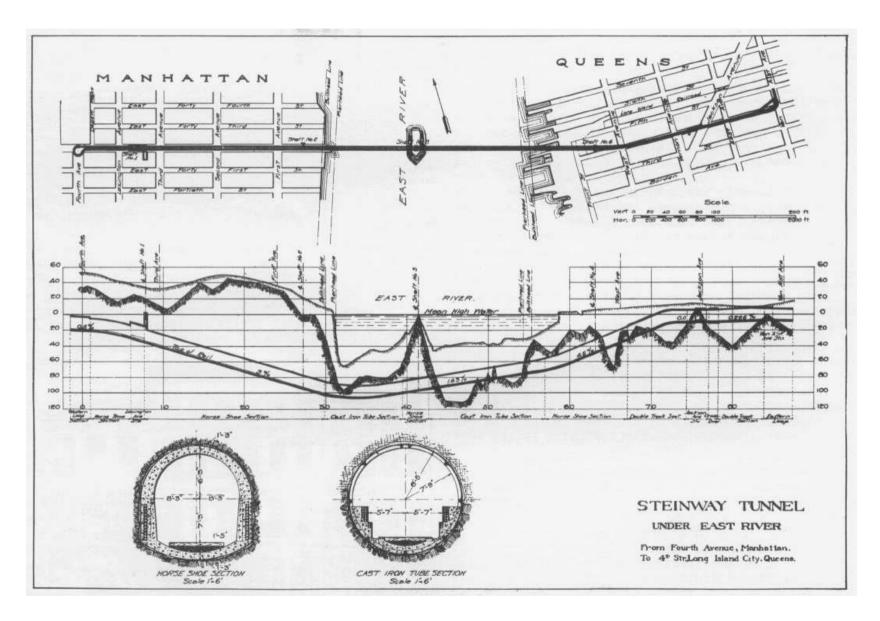
### Most Active Spot the World Has Ever Known

"...Grand Central Station as the main entrance to New York City is naturally a most important point in the local rapid transit system. The present Interborough Subway was laid out to pass its doors, the new Lexington Avenue Subway will come down its eastern side, and the McAdoo Tubes are to be carried up Sixth Avenue and under Forty-second Street to bring passengers from New Jersey to the great terminus. Three lines were designed to reach the Grand Central Station because of its existence, but to them must be added the very important Steinway Tunnel line, which will run across town to Times Square and was built from the end of Forty-second Street more fortuitously..."

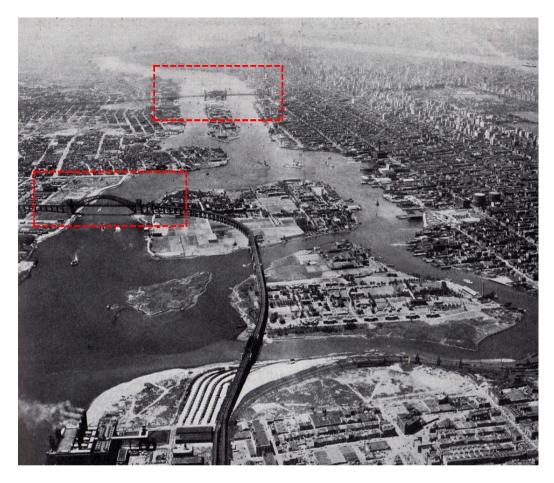
The New York Times, February 2<sup>nd</sup> 1913

### **The Steinway Tunnel**

On February 25<sup>th</sup> 1885, a group of prominent *Long Island* businessmen incorporated the East River Tunnel Railroad Company, under the General Railroad Act of 1850. The purpose of their plans was to construct a tunnel railroad from *Ravenswood*, north of *Long Island City*, to a convenient point in *Manhattan* that would serve as a direct connection between the Long Island Rail Road and the New York Central & Hudson River Railroad. An engineering firm was hired to survey the river bottom for appropriate tunnel sites, but after this work was accomplished nothing more was done. In 1887, the company was reorganized as the New York & Long Island Railroad Company. On January 13<sup>th</sup> 1890, the route was finalized in a map filed in the register's office that placed the tunnels under 42nd Street. This map was also the first to show the Long Island City route. The Manhattan route was as follows: begin under the corner of W. 42nd Street and 10th Avenue, then easterly under 42nd Street to the East River. At W. 42nd Street and 10th Avenue, the line was to surface and split into two spurs. One spur was via open cut and private right-of-way to *W. 43rd Street* and *11th Avenue*, with track connections to the NYC&HRRR while the other spur was to terminate at a *Hudson River* pier (via private right-of-way) at *W. 41st Street* and 11th Avenue. *William* Steinway, founder of the Steinway & Sons Piano Company, owned a sizable part of Long Island City real estate and owned the Steinway and Hunter's Point *Railroad* which was a local horse car line. By obtaining control of the tunnel company, it would increase the value of his properties. It was his plan to operate the tunnels by electricity which had recently been harnessed for electric traction motors. Stations were to be scattered along the route for both passenger and 418 freight service.

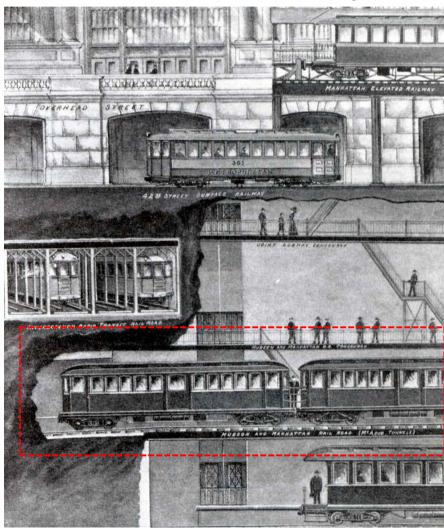


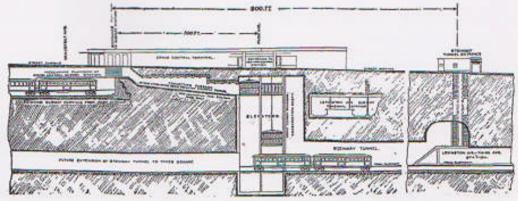
The financial Panic of 1893 and continual flooding caused the tunnel to be abandoned on February 2<sup>nd</sup> 1893. From that time until Steinway's death in 1896. periodic attempts were made to revive the project. In February 1902, August Belmont, Jr. took an interest in the project. Belmont had inherited his fathers vast fortune in 1890 and was an astute financier in his own right. He was also a friend of Steinway and watched with interest the progress and subsequent failure of the tunnel project. He entered the tunnel construction field in New York in 1900 by assuming the cost of building the Interborough Rapid Transit Company (IRT) and its plan of equipping and operating the first subway. The revived tunnel program became known as the "Belmont Tunnels" (although Belmont preferred to have them known as the "Steinway Tunnels"). New Preliminary surveys and tunnel plans were prepared between 1902 and 1905, when construction was resumed. About the time this was all taking place, the *Pennsylvania Railroad* acquired control of the Long Island Railroad (LIRR) and announced plans for the tunneling of both the *Hudson* and *East River/s* as well as the construction of a huge station between 32nd and 33rd Street/s in Manhattan. Plans were also being pushed by the New York Connecting Railroad to tie in the LIRR, the New York, New Haven & Hartford Railroad, and the Pennsylvania Railroad via a huge bridge over the Hell Gate section of the East River which would nullify the earlier plans of the Steinway Tunnel backers. With the tunnels being planned for a lighter form of traction, costs could be lowered somewhat. With the changing of the plans, the connections originally proposed to the NY&HRRR were dropped and the tunnel terminal in Manhattan was to be a two track pocket under Park Avenue and E. 420 42nd Street. However, this was changed to a loop plan in 1904.



<u>Above</u>: view looking south at *Hell Gate Arch* (left) and portion of the RR viaduct (over *Ward* and *Randall Island/s*, ca. 1927). The *Bronx* is in the foreground, *Manhattan* at right, *Queens* at left and *Roosevelt Island* and the *Queensboro* (a.k.a. *59<sup>th</sup> Street*) *Bridge* at top left-center. Trains crossing the Hell Gate Arch could continue through the *East River Tunnel/s* to *Penn Station* and/or enter the *Sunnyside Yard*. Another integral leg of the *New York Connecting Railroad* (NYCRR) brought freight trains to terminals on the *Brooklyn* waterfront, but no further. The intended cross-bay tunnel at the *Narrows* was never realized. <sup>421</sup>

"...the Interborough Subway has been built on the first level just below the surface of the street...the Lexington Avenue Subway will occupy the first level along that thoroughfare. Then the Steinway Tunnel...by reason of the necessity of getting beneath the bed of the East River, is on the third level...This leaves the second level to the McAdoo tubes..." The New York Times, February 2<sup>nd</sup> 1913



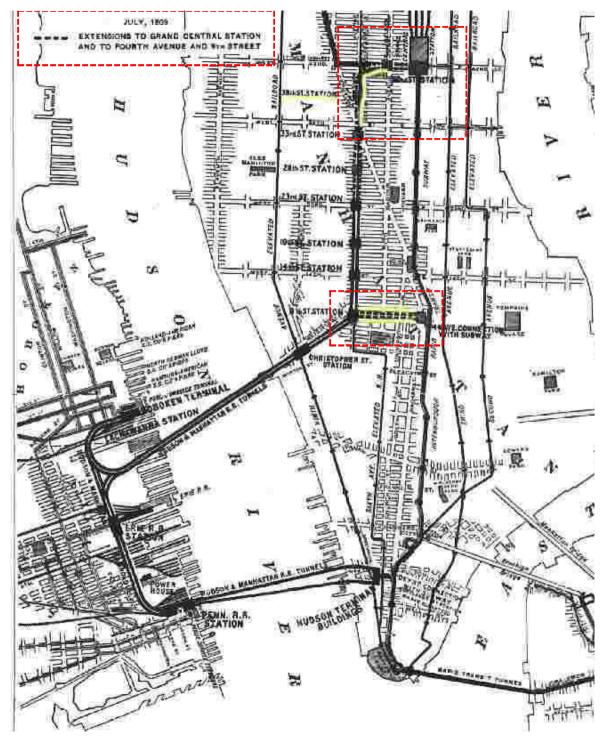


<u>Above</u>: cross-section of the *Steinway Tunnel* connection at GCT. It would eventually extend to *Times Square*.

Left: original plans for GCT show the Hudson and Manhattan Rail Road and the McAdoo Tunnels (outlined) on the terminal's second underground level (below the Concourse and the east-side IRT and above the "Belmont (a.k.a. "Steinway") Tubes" (3<sup>rd</sup> underground level). This connection was never realized. 422


"...The lowest of all will be the Steinway Tunnel, which will have immediately above it a mezzanine floor. Access to this will be obtained either by a stairway or by an elevator, which will run straight down from the great concourse of the subway system, which will be to all intents and purposes merely an extension of the concourse of the Grand Central Station itself. Then, above the Steinway Tunnel's mezzanine, will come the level consecrated to the McAdoo tubes...The trains from New Jersey, according to the rough idea at present entertained, will run in on two tracks, each of which will come to a dead end. A cross-over just outside the station will allow the trains to reach any track..."

The New York Times, February 2<sup>nd</sup> 1913

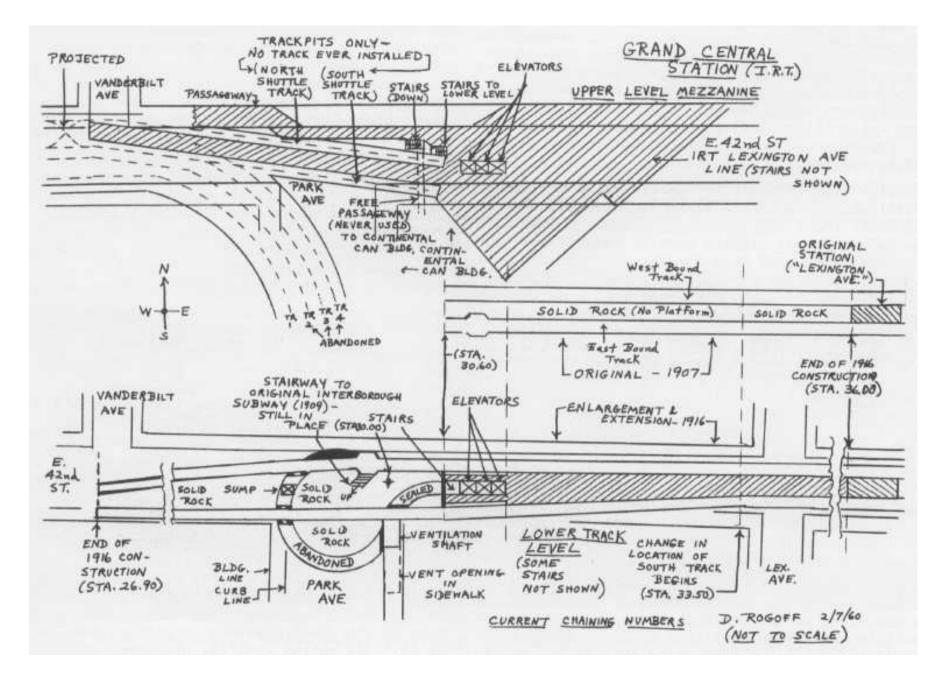


Left: map of the Hudson & Manhattan RR's planned Manhattan extensions, July 1909 (highlighted in yellow and outlined). Eastwards from 9th Street to the east side IRT (bottom) and northwards from **33rd** Street to GCT (top) were never completed, although the long and extremely wide IND pedestrian tunnel under Sixth Avenue from 34th to 36th Street/s is a vestigial remainder of the planned but never realized northwards extension of the New Jersey commuter line.


Belmont offered to sell the completed tunnels to New York City in 1907 over the objections of the *Public Service Commission*. Between the years of 1907 and 1915, the tunnels lay idle. On April 3<sup>rd</sup> 1913, the *City of New* York purchased the tunnels from Belmont for the construction of new subways and the extensions to existing lines. The original IRT plan was to resume trolley car operation through the tunnels, but this was discarded in favor of regular rapid transit train service. The tunnels were measured and only slight modifications were needed to allow for third rails and shoe clearance. The tunnel grades on the Queens side were as high as 4%, which were higher than elsewhere on the IRT. It was questionable whether the standard IRT car would operate efficiently on such grades so a revised type of subway car was designed and called the "Steinway." The Steinway was a motor car identical in appearance to the standard type of car but was lighter and had different motor gearing. It would only couple electrically to other similar cars or the later "World's Fair" cars. On June 22<sup>nd</sup> 1915 the official opening ceremonies were held at the Jackson Avenue (Queens) station with a speech given by August Belmont, Jr. A week after the opening, the official name of the line was changed to the "Queensboro Subway" (at the behest of the Queensboro Chamber of Commerce). 425



<u>Above</u>: GCT's *IRT Subway Station* prior to commencing operations (June 1915). The station runs in a northeasterly direction and does not follow any street lines. Rather, it cuts diagonally under private property and two separate streets. *Grand Central Station* was later lengthened by 535-feet (to the west) making it the longest station on the IRT.



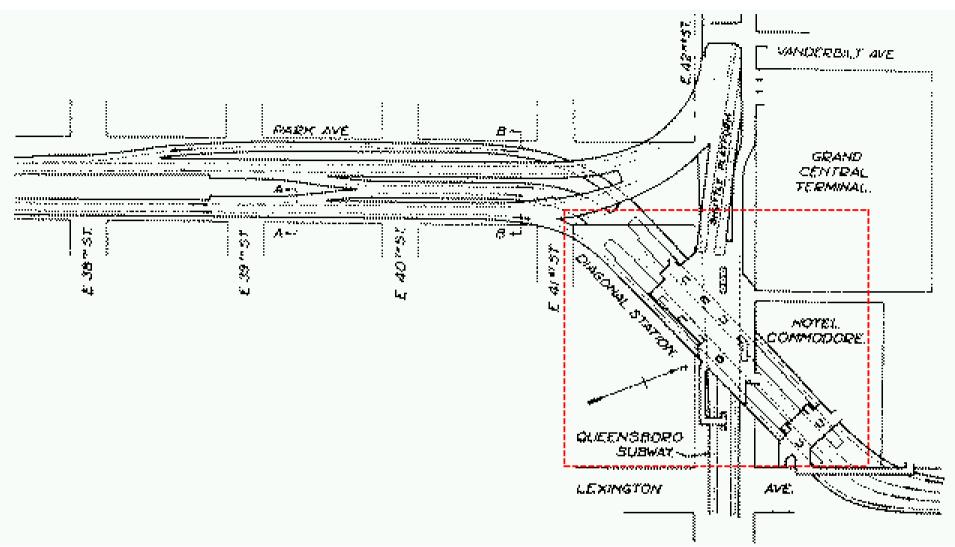
**Diagram of the Grand Central IRT Subway Station** 427



*Grand Central IRT Subway Station*, looking east (ca. 1960). Note the change in the grade as can be seen by the bending line of flourescent lights on the wall.  $^{428}$ 

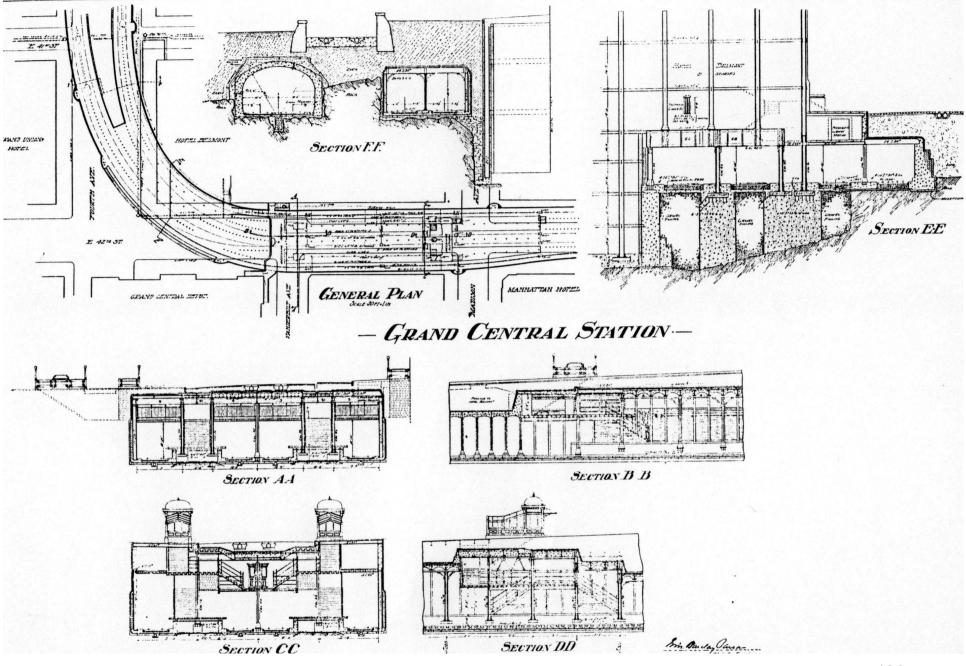
"...Above the McAdoo level will be the stratum on which both the present subway and the new Lexington Avenue trains will run. It is proposed to bring the Lexington Avenue line into Park Avenue by a curve under the site of the old hospital and the Grand Union Hotel, with the station stretching from Fortythird to Forty-first Street. Thus the two subways will meet at an angle a block or so south of Forty-second Street, and there will be plenty of space between them as they approach, to construct a large exchange station for passengers who wish to transfer from the Lexington Avenue across town by the shuttle service to the west side line at Times Square. They will only have to cross the platform without ascending or descending any steps. From this the ascent to the street will of course be easy, and it is the street which forms the sixth level from the bottom of the series..." The New York Times, February 2<sup>nd</sup> 1913

429



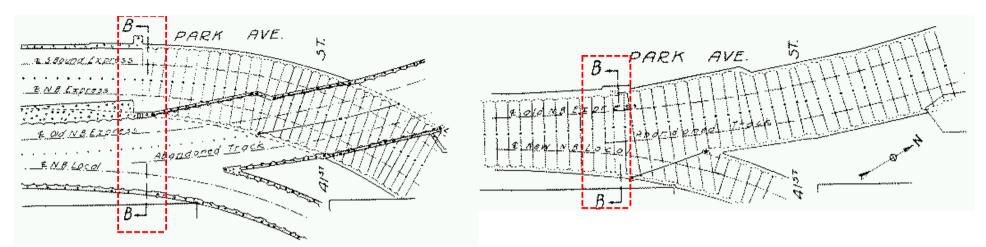
<u>Above</u>: the *Park Avenue - Lexington Avenue* connection cut diagonally across *42nd Street* and allowed for a large express station. This location brought the station as close as possible to GCT and enabled intercommunication of passengers by means of comparatively short underground passages. It also provided a convenient shuttle connection as well as an easy connection to the *Queensborough* subway, the latter by placing the Queensborough station. 430



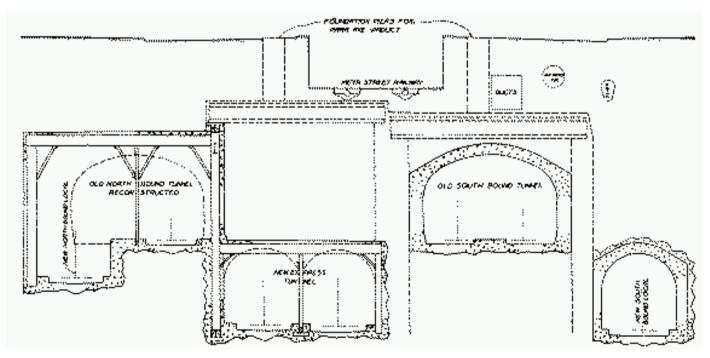


Diagramatic drawing of the "Diagonal Station" at GCT

432



<u>Left</u>: plan at roof level of old tunnel as reconstructed <u>Right</u>: plan at roof level of new express tunnel



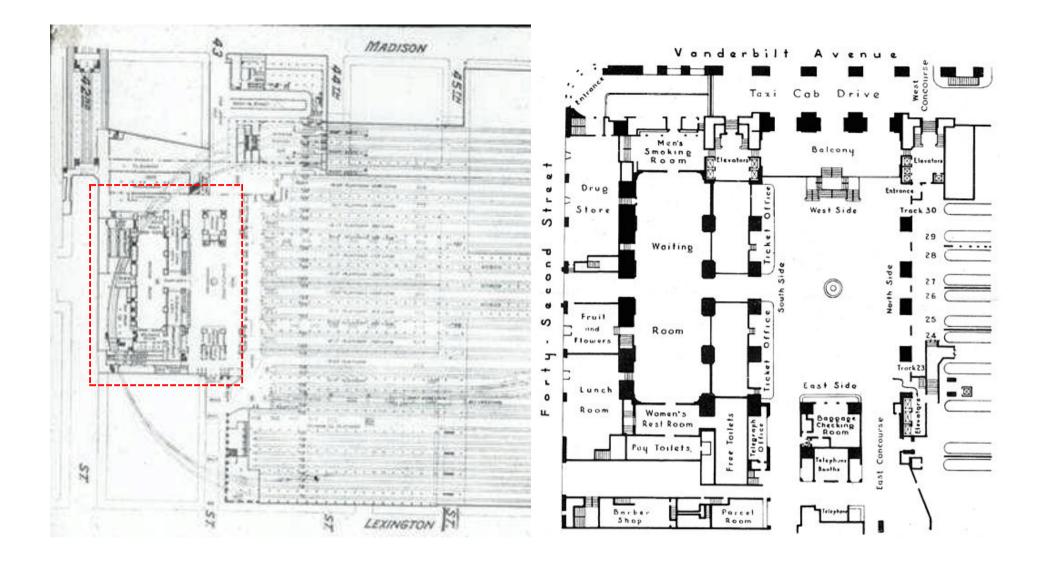
Cross-section B-B (at point on *Park Avenue* south of *42nd Street*) <sup>433</sup>




<u>Above</u>: *Marilyn Monroe* poses for the camera at the Grand Central subway station on March 24<sup>th</sup> 1955

"....The grand concourse floor of the terminal is on a level with the mezzanine or ticket-window floor of the subway. This distinction was accorded the concourse because it was found, by counting, that about eighty percent of the passengers coming to and leaving the terminal did so by way of the Interborough. Part of the complete terminal will be a great joint subterranean station for the converging lines of the city's underground transit. It will be shared by the present subway, the extended McAdoo tubes, the Steinway tunnel and the Lexington Avenue subway. All these and the surface and elevated lines will pour an unending stream of traffic into the waiting terminal, making it, perhaps, the most active spot the world has ever known..."

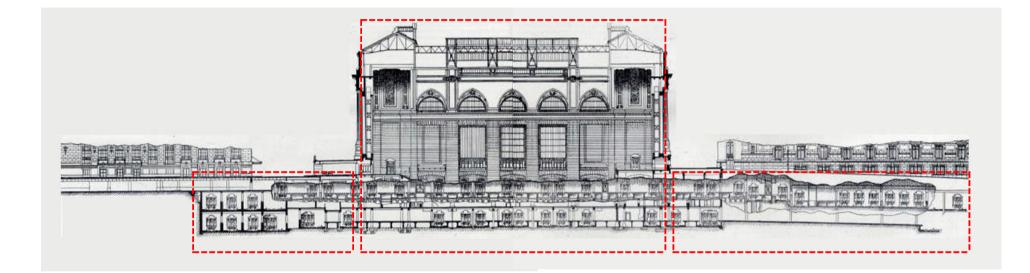
The New York Times, February 2<sup>nd</sup> 1913



Left: Grand Central Terminal plan and track layout Right: Upper Level (Concourse) plan



<u>Above</u>: caption: "Longitudinal section through the new Grand Central Station, New York. Showing the two tiers of track" 437



<u>Above</u>: caption: "General Sectional Views (longitudinal) Through the Terminal Buildings And Tracks Of The Grand Central Terminal – Incoming Station (left) / Sectional View Through the Concourse and Terminal Building (center) / Post Office and General Railroad Office Building (right)" "...the improvements will be possessed of an immense earning power that will go far toward making an adequate return on the entire investment. One of the most important and most interesting chapters in the world's history of railroading will be written when practice shows to just what extent the development of the air rights will serve to meet the overhead charges of the terminal and when it can be definitely stated to just what extent a big terminal in a big city can of itself be made a source of revenue instead of a tax upon the traffic..."

The New York Times, February 2<sup>nd</sup> 1913



Wilgus faced two problems now that the electrification and new terminal were given the blessings of the NYCRR's upper management;

• How to raze the old *Grand Central* while building the new terminal without disturbing train traffic flow;

• How to electrify the line and for what distance

For the latter, rather than electrifying the line just to the *Harlem River* (to satisfy the law), he determined it best to electrify the entire *Harlem Line* (extending twenty-three miles to *White Plains*) as well as the *Hudson Line* (extending thirty-three miles to *Croton*). Wilgus recognized the growing trade in commuters and doubted they would want to waste time transferring to steam locomotives once across the *Harlem River*. As well, the superior accelerating characteristics of electric trains made them ideal for a commuter railroad. However, electric motive power for trains was still in its infancy and had never been attempted on the scale Wilgus was proposing. There were many unknowns.

# **Electric Train Service Now**

Mount Vernon-Bronzville-Tuckahos Crestwood - Scarsdale - Hartsdale White Plains - North White Plains

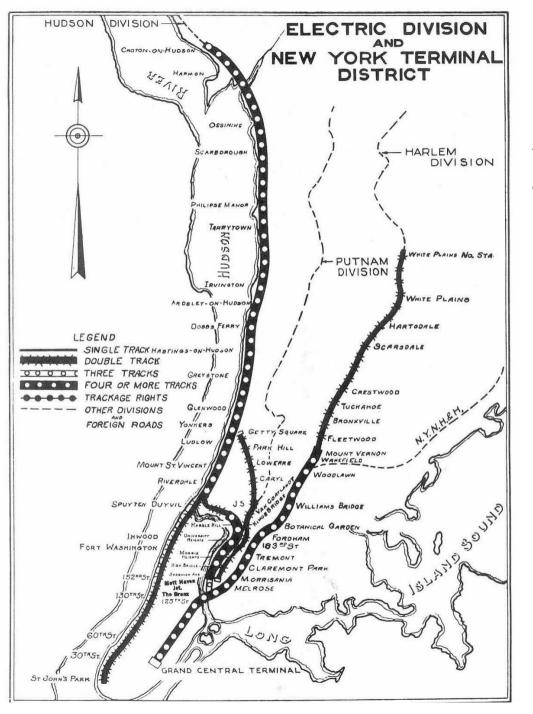
THIS solves the problem of living both in the City and out of it. It is only a matter of a few more minutes in the cars to secure lower rents—or your own home or farm—with sure and easy access to the life of the great city when desired. You keep the city income and make only the country expenditures.

#### SEND FOR BOOKLET




<u>Above</u>: newspaper advertisement for suburban electric train service on the *New York Central Railroad* (April 1910) 441

## **The Rock-Bottom Fact**



"...All this terminal city, this assemblage Of buildings of such varied purposes, was made possible by the installation of the electric motor. The scheme could not have been carried out – it could not even have been conceived – in the day of the dirt and smoke and noise of the old steam locomotive. The rockbottom fact of the entire enterprise is the electric motor, powerful, swift, silent, and clean..." The New York Times, 443 February 2<sup>nd</sup> 1913

# **The Father of Electric Traction**



"No existing railroad electrification anywhere in the world approached the scale of the Central's project or provided a model to duplicate" *Kurt C. Schlichting,* Author

RE: in 1885, an electric traction engine made an experimental debut on the *Ninth Avenue Elevated* line in NYC. Its slow speed and hazard from sparks proved unsatisfactory, and that was for a short-distance line - not long-distance as was being proposed. In 1897, *Frank Julian Sprague* – an associate of *Thomas Edison*, adapted a device he had invented for elevators to a tandem railroad car, each with its own electric motor capable of regenerating (returning) power to the main supply of electric motor driven equipment (for economy and braking). Additionally, Sprague developed a distorted system of compound field magnet winding that maintained a fixed, non-sparking position of commutator brushes and a three-point, wheelbarrow suspension of axle-mounted geared motors for electric railways, which was soon used universally for trolley-car equipment (1884 Sprague electric motor above). Unfortunately, the imperative for electric powered locomotives was still a few years away.




"A practical motor has been a want seriously felt in our system. The Sprague motor is believed to meet all the exigencies of the case, and the Edison Electric Light Company feels it can safely recommend it to all its licensees as the only practical and economic motor existing today."

### Thomas Alva Edison

RE: in 1883 (after resigning from the U.S. Navy) Sprague (left) become a technical assistant to Edison. In 1884, he resigned his position and started the Sprague Electric Railway & Motor Company. During the next two years, Sprague produced a number of inventions of major significance. The first was a constant-speed, non-sparking motor with fixed brushes. It was the first motor to maintain constant revolutions per minute (rpm) under differing loads. Sprague's invention caused such a stir at its first showing at the Franklin Institute's Electrical *Exhibition* in *Philadelphia* that the company sold 250 motors in just two years. 446






<u>Above</u>: the Siemens Electric Railway, laid down at the Berlin Exhibition of 1879. The short line was about six-hundred yards long and current was drawn from a third-rail between the track which acted as the return to the dynamo. The locomotive hauled a maximum of thirty passengers at a speed of about four mph. This photograph shows one of the earliest trainloads of passengers, seated upon three carriages.

<u>Left</u>: the three-HP electric locomotive built by *Werner von Siemens* for the Berlin Exhibition. The engine, which created a great sensation in its day, was mounted on a truck with the drive to the axle through spur gearing.




Sprague incorporated many of his inventions in the equipment his company installed for the *Richmond, Virginia Union Passenger Railway* (above) in 1887-1888; the first large-scale electric trolley line in the world. Within two years of its opening, 110 electric railroads using Sprague's equipment were built or under contract, including systems in *Italy* and *Germany*.

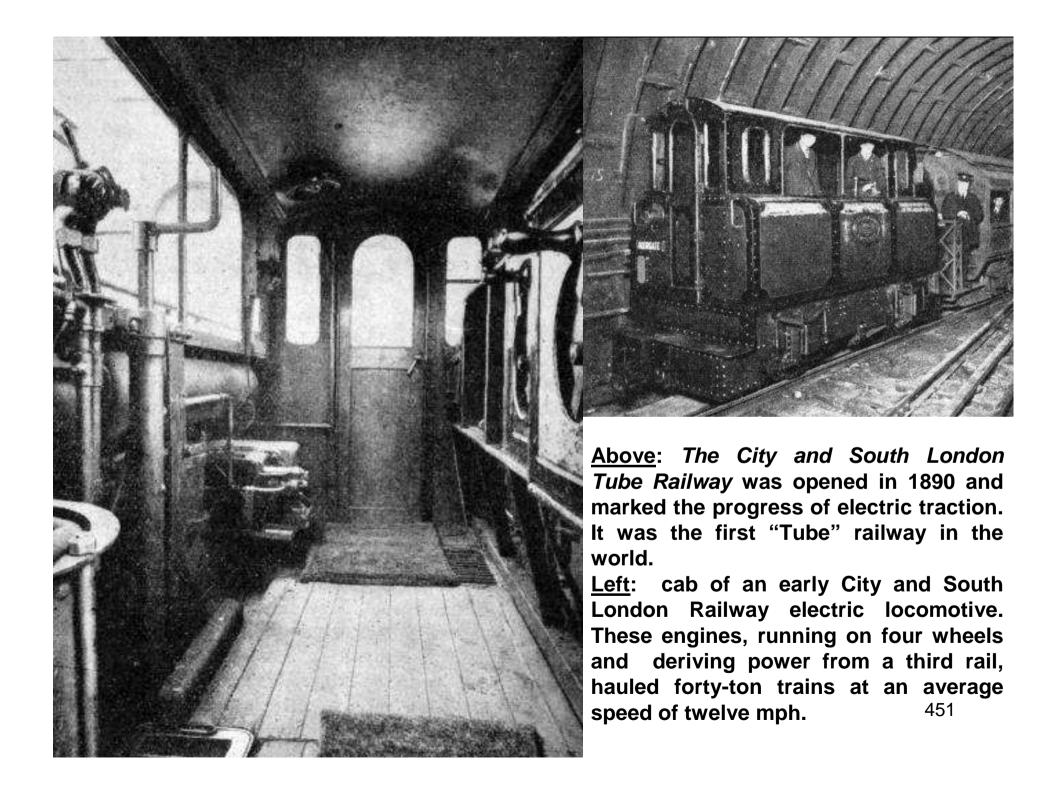





"Yesterday the cars were run regularly and very satisfactorily and greatly to the delight of the residents of that section who had long waited impatiently for the appearance in the midst of the horseless cars. When the cars did come there were crowds on the streets to bid them welcome, to compliment their beauty and to marvel at the manner of their running without either mules or dummies." Richmond Dispatch, May 4<sup>th</sup> 1888 RE: Frank J. Sprague's first electric traction trolley line in Richmond, VA (above). Derailing was a frequent occurrence in the early days of the electric trolley (left). 449




<u>Above</u>: in 1883, the "Gelegenheits-Gesellschaft" was founded by *Emil Rathenau* in *Berlin*. During the first years the company concentrated on the construction of illumination equipment. However, in 1888/89 its portfolio was quickly expanded to the construction of electrical railways based on the patents of the American inventor *Frank J. Sprague*. In 1889, a separate *AEG Railway Division* was founded which was responsible for the construction of the first electrical tram line in *Halle* in 1891.






Left: Electric Locomotive No. 1 on the City and South London Railway. The engine had four wheels and weighed about twelve-tons. It was fourteen-feet long, 6-feet, 8-1/2 inches wide, and 8-feet, 6-inches high. Each axle was driven by an independent motor. These motors each developed 50-HP, giving a tractive effort of 3K-pounds.

<u>Right</u>: undercarriage of *Electric Locomotive No. 1*. The armature (seen in the photograph) were built directly on the axles. The field magnets surrounding the armatures, were supported by brackets bearing on the axles and by links connecting the yokes to a cross beam of the locomotive frame.



<u>Above</u>: in October 1903, the *Siemens* three-phase express electric railcar reached a speed of 210 km/h between *Marienfelde* and *Zossen* (near Berlin)

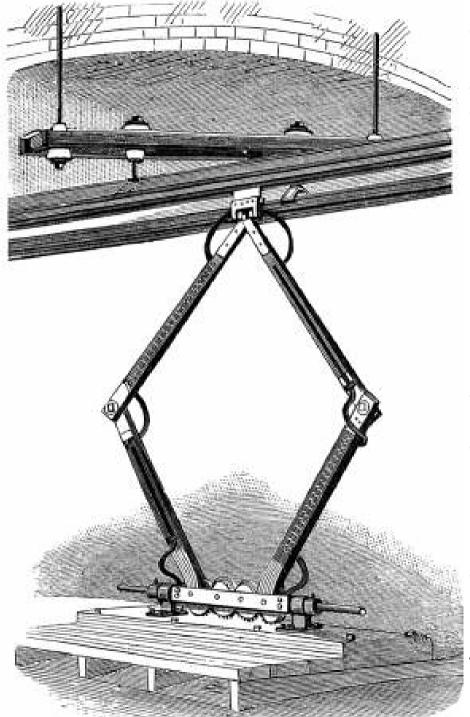


Managed by Kalman Kando (1869–1931), the Ganz Factory (Hungary) played a role in manufacturing railway engines for electric traction in the late 19th Century. Ganz produced the first three-phase engine commissioned to operate along the banks of *Lake Geneva* in 1898 (above). Engines of the same make were used along the *Valtellina* railway in *Italy* at the beginning of the 20th Century (1902). This was the world's first railway section operated with high voltage *Alternating Current* (note the *Pantograph* atop engine to supply the electric motor with power from overhead *Catenary* power lines), with every essential component <sup>454</sup>

A debate ensued as to which type of current; AC or DC, should be applied to electric railways. George Westinghouse advocated the former while Thomas Edison and Frank Sprague lobbied for the latter. The NYCRR followed the lead of the Baltimore & Ohio Railroad selecting Direct *Current* (DC) energizing a third-rail delivering power to the each electric car via a "shoe" (extending from the motor). The Central began operating electric trains from Grand Central in 1906 - two years ahead of the mandate. The New Haven line followed suit in 1907 using DC on the Central's line but switching to an Alternating Current (AC) via an overhead pantograph on their own lines in Connecticut. Because of the New Haven & Hartford Railroad's decision to use 11K-Volt AC overhead motive power on its own tracks from *New Haven*, *CT* to the junction with the New York Central system at Woodlawn, NY, from that point on entry to GCT required third-rail, 660-Volt DC. For through trains, the New Haven switched to *Pennsylvania Station* in 1917, but trains terminating in New York used GCT. This required the New Haven trains to lower their overhead pantograph collectors and unfold shoes to connect to the New York Central's third rail.

"...The direct-current system, it is said, has the advantage that the third rail affords a more compact and ship-shape system of construction; that the pressure is lower; and that the risks of accident are reduced practically to the vanishing point..." The New York Times, February 2<sup>nd</sup> 1913

456



There were serious operational deficiencies be resolved. Single-phase AC still to technology was still being developed at the time and the installed system had little in the way of power factor compensation and regulation was limited. Also, overhead catenary wire suspension and the Pantograph power collectors both suffered from a variety of mechanical problems. As a result, the New *Haven* line had major start-up problems and, initially, New York Central locomotives had to be used to pull the New Haven trains between Grand Central and Woodlawn, with steam power retained on the New Haven property. In the first months, the situation appeared so bleak that New Haven management threatened Westinghouse with litigation if the problems weren't resolved. In time, the difficulties were overcome but the initial problems underscored the wisdom of Frank Sprague's insistence on the superiority of DC traction for GCT.


Left: Early (1895) flat Pantograph on a Baltimore & Ohio Railroad electric locomotive. 457



"The electrical engineers and management of the New Haven Railway were bold indeed to venture into a new and relatively untried system of electrification...now this system is almost universally preferred for long distance, heavy traction, railway electrification" C.E. Smith, Vice President - New Haven & Hartford Railroad



Above: early Sprague MU cars on the South Side Elevated Railroad in Chicago, Illinois (April 1898). A new fleet of 180 MU Sprague-GE cars (the "GE" was added to the name of the cars after General Electric bought the Sprague Electric Company) were introduced for suburban travel, and testing of the electric locomotives started in 1904. The locomotives included many innovations, one of which was a gearless "bipolar" motor, based on earlier Sprague concepts. As late as 1981, some of these locomotives were still in use in the GCT yards. Power was supplied by two railroad generating stations (one at *Glenwood*, in *Yonkers* and the other at *Port Morris*, in the *Bronx*) to conversion substations that supplied 660-V DC traction power. Substations were a standard technology for street railway and utility companies (a technique that *Frank Sprague* had first proposed in 1886 in a report to the Edison Electric Illuminating Company of New York). Limited electric train service from Grand Central began in September 1906, but GCT and electrification of the tracks all the way to Croton-on-Hudson were not completed until 1913. The GCT installation operated with minimal problems. MU cars quickly assumed the commuter runs, while the electric locomotives took over long-distance trains in the electrified zone. Top speed for electric locomotives was 40 mph while the multi-unit suburban trains reached 52 mph. 459



'With the exception of the jolting up of the passengers in the run from Fifty-sixth to Fifty-second Street over a 'dead' track and the old style interlocking switches, the trip was made with the usual speed and a great deal more comfort than the ordinary method of railroad traffic affords. The party, made up of electrical engineers from all over the country and many railroad men gathered at Highbridge to enter the train, which was made up of two private cars and two Pullman coaches." The New York Times, October 6<sup>th</sup> 1906 460


# Nosing



"Dashing northward through the Bronx at a speed, some say of sixty miles, others a hundred, but officials claim only of thirty-five or forty miles an hour, the White Plains and Brewster Express, one of the first new electric trains over the New York and Harlem Division of the New York Central Railroad, was wrecked in fearful fashion near 205th Street at 6:40 o'clock last night. It was in many respects the worst wreck the Central has had in years. At midnight it was estimated that eighteen persons were dead, including many women, and more than 70 injured, many of them seriously. The train consisted of five passenger cars with two of the new electric motor cars ahead of them. Near 205th Street four of the five passenger cars, beginning with the last, toppled over on their sides, left the tracks, and with the shrieking passengers in them, were dragged over the ties for a distance of nearly 200 yards before the train was brought to a standstill." 462

The New York Times, February 17th 1907

In the early evening of February 17<sup>th</sup> 1907, the 6:15 express to *White Plains* flew off the tracks as it rounded a curve in the Woodlawn section of the Bronx (at 205th Street). It was a serious accident. Twenty commuters died at the scene and another one-hundred and fifty were critically injured. Memories of the January 1902 Park Avenue Tunnel crash, little over five years earlier, were still in the public consciousness. If not, the local press was sure to remind them. The NYCRR officially blamed a faulty rail, but they knew better and so did Chief Engineer Wigus. "Nosing" was a problem whereby the disproportionate weight of the electric engine towards the front tended to spread apart the rails. The NYCRR and General Electric as well as Wilgus were aware of the problem and were making efforts to correct it. In a report after the accident, the Chief Engineer meticulously documented his findings outlining nosing as the cause of the crash. If this report became public, it would be devastating to the NYCRR and Wilgus was advised to destroy it by the RR's chief counsel and complied. When in the summer of 1907 Wilgus learned that the Central was redesigning the electric engines without consulting him, he resigned from his very respectable \$40K per year position as Chief Engineer of the New York Central Railroad. To prevent the Central from making him a scape-goat for the accident, Wilgus carefully recreated his findings and sent the papers to the New York Public Library for safekeeping. He let it be known to the senior management at the NYCRR that the papers existed and if they had any ideas of trying to blame him for the February 1907 accident, the papers would "go public." The papers remained unopened in the NYPL until after Wigus' death in 1949 and remain archived there. 463



<u>Left</u>: prototype ALCO/GE *New York Central & Hudson River Railroad* electric locomotive (as depicted on a 1907 postcard)

<u>Right</u>: *S-motor 109* was part of the initial order of electric locomotives built for GCT service by *Alco* in 1906. While replaced by larger locomotives, many served into the 1960s as switchers, the last being retired by the MTA in 1981. In the spring of 1946, the country found itself gripped by a nationwide strike staged by coal miners and railroad workers. President Truman seized control of the railroads and demanded both sides work out their differences. They eventually did (at the threat of being drafted) and, no doubt, these *New York Central* employees were glad to be going back to work.





Clockwise from top left: R-S-T electric engine/s of the NYCRR

## A Night of Rest Between New York or Boston and Chicago

O<sup>th</sup>Century Limited

That is what you can count upon when you take the famous Twentieth Century Limited over the gradeless "Water Level Route" of the New York Central Lines.

All the conveniences of your home-the huxuries of the finest hotel or club-add to your comfort and enjoyment.


Lv. New York		Lv. Chicago	2.30 p.m.
Lv. Boston	THE REPORT OF THE PROPERTY OF	Ar. Boston	
Ar. Chicago	8.55 a.m.	Ar. New York	k 9.25 a.m.

"The Train that Saves a Business Day"

FWYORK

EWYOR

Above: the NYCRR exploited the concept of "air rights" to build over their property. which would eventually completely cover over the tracks. But when GCT first opened, not everything was covered. In this scene from June 1914, the platforms are exposed and a T-1 electric engine leading the Central's flagship İS Twentieth Century Limited (period ad at left) from GCT. 466






<u>Top Left</u>: an engineer waves as his diesel-electric locomotive arrives at GCT (1934)

Top Right & Left: a NYCRR streamlined locomotive races towards *Chicago* pulling the *20th Century Limited* behind at up to 123 mph. It could make the 961 mile trip between GCT and Chicago's *LaSalle Station* in 960 minutes. <sup>467</sup>

"To demonstrate that steam remains supreme in railway transport, the New York Central Railroad operated from Albany to New York yesterday a streamlined edition of its Twentieth Century Limited behind a locomotive which, in trial runs, had attained a speed of 123 miles an hour. Described as a 'luxury liner,' the train consisted of light-weight steel cars. Built at a cost of \$6,162,000, the train was an expression of the best engineering talent of the railroad and of the Pullman Company. When it goes into regular service on June 15 it will cut the present minimum running time between New York and Chicago by a half hour, making the run in sixteen hours....New York Central engineers aboard the train asserted that neither electric nor Diesel-electric locomotives could surpass the rating of the new Twentieth Century engine. Although the new locomotive has a power rating 15 per cent ahead of its predecessor types, it weights two and one-half tons less." 468

The New York Times, June 10<sup>th</sup> 1938



<u>Above</u>: eighty-thousand people turned out to see the engine and tender of a new streamlined train: *The Burlington Zephyr* (*New York* to *Boston* run), on view in GCT (December 1934). The NYCRR planned to gradually convert all of their locomotives to this newer, more aerodynamically <sup>469</sup>

# *"It had the self-assurance of a Wall Street Banker's business suit, with blue chalk stripes and an Art Moderne drumhead glowing red and blue as it raced along the right-of-way"*

Al Gengler, Railroad Enthusiast


RE: the streamlined locomotives of the *20th Century Limited.* At night, the engine's wheels were lit for maximum speed effect. The only competition for the Limited was Pennsy's *Broadway Limited* which had begun competition with the Limited for the *New York* to *Chicago* run in 1912. By the mid-1930s, it too was featuring streamlined locomotives.

# **Streamlined to the Last Rivet**

"The Flash Gordon zip and gleam of modern, streamlined, air-conditioned railway travel have been taken for granted for years by cinemaddicts, toy makers, and U. S. travelers in the West. Last week Eastern railway passenger travel suddenly got Flashed up when two of the nation's most famous trains, New York Central's Twentieth Century Limited and Pennsylvania's Broadway Limited, were streamlined to the last rivet and brake beam and made into the first all-room Pullman trains in the U.S. Tie-for-tie competitors for 36 years, the Century and Broadway, now alike in contour as a brace of eels, glided off this week on the Manhattan-Chicago run in what looked like another dead heat. Each was scheduled to make the run in 16 hours, a half-hour faster than before. This meant that Central's blue-streaked, silver Century must cover its 960 miles in 960 minutes, the gold-banded, Tuscan-red Broadway its 908 miles in the same time...The new Century and Broadway are composed of company-owned baggage and public cars coupled with matching all-room sleepers built by Pullman Co. Each has eight all-room Pullmans, accommodations including snug roomettes, single and double bedrooms, compartments, drawing rooms. Each has two diners. The Century's, informal but sober, stick to rust tones and grey. The Broadway's, more splendiferous, have a speak-easy style midsection with sideseat nooks. Each has a bar-lounge, the Century's, mannish, leathery, the Broadway's, like an intimate cocktail room." *Time* magazine, June 20<sup>th</sup> 1938



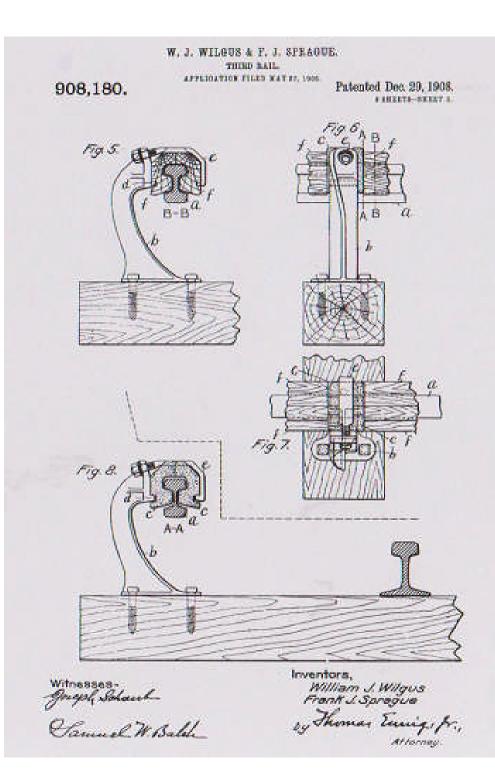
With hundreds of commuter and long-distance passenger trains using Grand Central *Terminal* daily, the car inspectors were kept busy. Trains would arrive, be pulled into the yards, turned around, and be made ready for departure as quickly as possible. Car inspectors were responsible for checking and certifying that everything was roadworthy. It was dirty, grimy work climbing under and around the trains as they sat at the platforms.



<u>Above</u>: at the foot of Tracks 20 and 21, the newest in locomotive technology (*New Haven Railroad's EMD FL9* on the left, built 1956-1960) and some of the oldest (*New York Central's* T-3 class of electric on the right, built 1929-1930). The New Haven Railroad served GCT as well as the *Pennsylvania Station*. Both required the use of a third rail to enter the tunnels which led to EMD developing a "dual-mode" locomotive that could run off electric or diesel. A total of 60 FL9's were built for the New Haven, with more than half surviving to the *Metro-North* era. The last FL9 was retired in 2009, with many surviving at museums and tourist railroads throughout the eastern U.S.

# **The Great Work**

"The great work undertaken and practically completed by you, of changing the power within the so called electric zone and reconstruction of Grand Central Station, was the most stupendous work of engineering I have ever known..." W.C. Brown, Senior Vice President, NYCRR RE: excerpt from a letter Brown wrote to William J. Wigus (upon his resignation in July 1907) in praise of services rendered



Wilgus received some of measure satisfaction when, in 1909, Warren & Wetmore re-included the "overhead street" that brought Park Avenue around GCT that they had dropped previously. His name was never mentioned at the formal opening of the terminal on February 2<sup>nd</sup> 1913 and his grandiose plans for sixty-miles of rail-freight tunnels linking Manhattan with New Jersey via Staten Island would never be realized, but he had other successes of which he could be proud. He opened an engineering consulting practice advising railroads on construction, improvement and maintenance issues. Serving on the staff of General John J. "Blackjack" Pershing during WWI, he is credited with having developed the winning strategy for the Battle of Saint-Mihiel. In conjunction with Frank J. Sprague, Wigus designed and patented the Wilgus-Sprague Bottom Contact Third Rail System (left) and he served as president of the NY Chapter of the ASCE in later years. 477